PeerJ

Native trees of Mexico: diversity, distribution, uses and conservation

Oswaldo Tellez^{1,*}, Efisio Mattana^{2,*}, Mauricio Diazgranados², Nicola Kühn², Elena Castillo-Lorenzo², Rafael Lira¹, Leobardo Montes-Leyva¹, Isela Rodriguez¹, Cesar Mateo Flores Ortiz¹, Michael Way², Patricia Dávila¹ and Tiziana Ulian²

¹ Facultad de Estudios Superiores Iztacala, Av. De los Barrios 1, Los Reyes Iztacala Tlalnepantla, Universidad Nacional Autónoma de México, Estado de México, Mexico

² Wellcome Trust Millennium Building, RH17 6TN, Royal Botanic Gardens, Kew, Ardingly, West Sussex, United Kingdom

* These authors contributed equally to this work.

ABSTRACT

Background. Mexico is one of the most floristically rich countries in the world. Despite significant contributions made on the understanding of its unique flora, the knowledge on its diversity, geographic distribution and human uses, is still largely fragmented. Unfortunately, deforestation is heavily impacting this country and native tree species are under threat. The loss of trees has a direct impact on vital ecosystem services, affecting the natural capital of Mexico and people's livelihoods. Given the importance of trees in Mexico for many aspects of human well-being, it is critical to have a more complete understanding of their diversity, distribution, traditional uses and conservation status. We aimed to produce the most comprehensive database and catalogue on native trees of Mexico by filling those gaps, to support their in situ and ex situ conservation, promote their sustainable use, and inform reforestation and livelihoods programmes.

Methods. A database with all the tree species reported for Mexico was prepared by compiling information from herbaria and reviewing the available floras. Species names were reconciled and various specialised sources were used to extract additional species information, i.e. endemic status, threat status, availability in seed collections, reports on plant uses and conservation actions currently in place. With this information, a comprehensive catalogue of native trees from Mexico was redacted. Available georeferenced records were used to map each species distribution and perform spatial analyses to identify gaps of information and priority areas for their conservation and exploration.

Results. Mexico has at least 2,885 native tree species, belonging to 612 genera and 128 families. Fabaceae is the most represented family and *Quercus* the most represented genus. Approximately 44% of tree species are endemic to the country. The southern part of the country showed the highest values of species richness. Six hundred and seventy-four species have at least one documented human use. In terms of conservation assessment, ca. 33% of species have been assessed by either the IUCN Red List (919) or the National protection catalogue "NORMA Oficial Mexicana NOM-059" (29) or both (45). Additionally, 98 species have been included in the CITES listing for protection. In terms of existing conservation efforts, 19% of species have ex situ protection in seed banks, while protected areas overlap with all the identified peaks of species richness, except for those in the states of Veracruz and Chiapas. This work constitutes a key

Submitted 4 May 2020 Accepted 17 August 2020 Published 18 September 2020

Corresponding author Mauricio Diazgranados, M.Diazgranados@kew.org

Academic editor Alastair Potts

Additional Information and Declarations can be found on page 19

DOI 10.7717/peerj.9898

Copyright 2020 Tellez et al.

Distributed under Creative Commons CC-BY 4.0

OPEN ACCESS

milestone for the knowledge, management, and conservation of the Mexican native trees. The two areas with high density of tree species identified in Veracruz and Chiapas represent two priority areas for tree conservation in Mexico, where integrated in situ and ex situ conservation efforts should be focused.

Subjects Biodiversity, Biogeography, Conservation Biology, Plant Science **Keywords** Árboles, Biodiversity conservation, Distribution maps, Natural capital, Priority areas, Seed bank, Species richness, Threatened species

INTRODUCTION

The biological, ecological and economic importance of trees is unquestionable. They are the main components of the forest ecosystem biomass, hosting ca. 50% of terrestrial biodiversity (*Millennium Ecosystem Assessment, 2005*). Tree–based ecosystems play an important role in the earth biogeochemical processes, containing ca. 50% of the available terrestrial carbon (*FAO, 2010*; *Millennium Ecosystem Assessment, 2005*), and therefore, they are crucial to mitigate the effects of human driven climate change. Trees and forests also provide vital ecosystem services such as clean water and prevention of soil erosion, as well as many direct benefits for human wellbeing (e.g., food, medicine, timber; *Millennium Ecosystem Assessment, 2005*). Despite their widely documented importance, only recently a comprehensive assessment of the number of tree species known to science in the world was published. In this assessment, it is suggested that globally there are approximately 60,000 tree species (*Beech et al., 2017*). Nearly half of these tree species are found in just 10 families, with the richest families being Fabaceae, Rubiaceae and Myrtaceae, and the countries with the most tree species being Brazil, Colombia and Indonesia (*Beech et al., 2017*).

Mexico has ca. 23,000 vascular plants and is the fourth most floristically rich country in the world, after Brazil, China and Colombia (*Ulloa Ulloa et al., 2017*; Villaseñor, 2016). Over 50% of the Mexican plant species are endemic to the country and this high level of endemism is surpassed only by South Africa among mainland countries in the world (Villaseñor, 2016). Despite the richness of Mexico's flora, its inventory and mapping are incomplete (*CONABIO, CONANP, TNC, 2012*; Villaseñor, 2016).

Many important studies have been dealing with Mexican tree species, dating as far back as early in the previous century (*Barwick, 2004; Pennington & Sarukhán, 2005; Ricker et al., 2013; Ricker & Hernández, 2010; Standley, 1920-1926; Villaseñor & Ibarra-Marníquez, 1998; Villaseñor & Ortiz, 2014*), including studies on specific taxonomic groups (*Farjon, 1990; Farjon, 2001; Farjon, 2005; Farjon, Pérez de la Rosa & Styles, 1997; Sousa, Ricker & Hernández, 2001*), and regional floras, such as the Vascular Plants of the Americas, Flora of North America, Flora Neotrópica, Flora Mesoamericana, Flora of Veracruz, Flora of Bajío, Flora Novo-Galiciana, Flora of Guerrero, Flora of Jalisco, and Flora of the Tehuacán-Cuicatlán Valley. Other significant efforts contributing to knowledge of the Mexican trees include regional studies, such as in the state of Veracruz (*Ibarra-Manríquez & Sinaca, 1995*), in the Yucatán Peninsula (*Ibarra-Manríquez, Villaseñor & Durán-García, 1995*),

in the state of Sonora (*Felger, Johnson & Wilson, 2001*), and in the central and northern regions of Mexico (*Villanueva-Díaz et al., 2006*).

A recent study suggested that Mexico has 3,364 tree species, and it is therefore among the top ten countries for tree species richness (*Beech et al.*, 2017), with figures rising to ca. 3,500 species according to the last updates (GlobalTreeSearch, 2019). However, the focus of this study, being at a global level, lacked comprehensive species information at country level. It also lacked information on distribution, conservation status and uses of Mexico's trees. Given the importance of trees for many aspects of human well-being, including material and non-material goods (e.g., food and medicinal resources, and recreational experiences, respectively) and regulation services (e.g., carbon sequestration), the need to have a more complete understanding on the diversity, distribution and status of Mexico's trees has been recently recognised as a critical knowledge gap (Sarukhán et al., 2010). This is particularly the case, given that the world's human population is projected to reach 9.6 billion by 2050. Along with population growth, the demand for energy and wood products for both industrial and domestic uses is expected to increase by 40% in the next 20 years (FAO, 2010). The demand for other forest-related goods (food, medicine, fodder and other commodities) is also predicted to increase (FAO, 2014), putting at risk the global natural resources of forests and their associated traditional knowledge. Loss of forest through land use change is also a serious problem in Mexico. Coverage of tropical and temperate forests in the country represented only 38% of their original extent by 2002, with the largest losses taking place in the tropics (Sarukhán et al., 2010).

To counter the forest loss, some large scale reforestation programmes have been activated in the past few decades in this country (*Sarukhán et al., 2010*). However the lack of information on native woody species has often led to the use of a few exotic species such as *Eucalyptus* and *Casuarina* spp, in the Millennium Seed Bank (MSB) of despite many woody native species of Mexico being potentially suitable for reforestation purposes (*Vázquez-Yanes & Batis, 1996*).

In situ conservation measures, such as the protection and restoration of natural habitats, are the best methods of preserving plant diversity (CBD, 2002). In Mexico, the National Commission of Protected Natural Areas (CONANP) currently administers 182 federal natural areas, 176 of which are terrestrial and cover ca. 45 million hectares (CONANP, 2017). Ex situ conservation provides a complementary way to prevent immediate extinctions. Botanic gardens conserve plant diversity and can prevent extinction through integrated conservation actions (Mounce, Smith & Brockington, 2017; Oldfield, 2009), while seed banks allow the preservation of large amounts of genetic material in a small space and with minimum risk of genetic damage (Iriondo & Pérez, 1999), at least for species with orthodox (i.e., desiccation tolerant) seeds. Since February 2002, seeds of Mexican native species were collected and stored at the Facultad de Estudios Superiores, Iztacala (Fes-I) Seed Bank at the National Autonomous University of Mexico (UNAM) and duplicated in the Millennium Seed Bank (MSB) of the Royal Botanic Gardens, Kew (RBG Kew) in the UK, as a result of several collaborative projects between the two institutions (León-Lobos et al., 2012; Rodríguez-Arévalo et al., 2017). In situ and ex situ conservation approaches should be viewed as complementary rather than alternative. However, while there are

economic drivers working against in situ conservation, ex situ conservation must still address some technical challenges, particularly for trees (*Li & Pritchard, 2009; Pritchard et al., 2014*). Around 33% of the tree species worldwide are reported to be likely to produce desiccation sensitive seeds (*Wyse & Dickie, 2018*) and therefore not suitable for ex situ conservation under standard seedbanking techniques.

Thus, this paper aims to provide and map taxonomic, geographical, ethnobotanical and conservation information on native tree species of Mexico, in order to provide a first, comprehensive account of this incredible natural capital and support their conservation and sustainable use in reforestation and livelihoods programmes.

MATERIALS & METHODS

Study area

Mexico covers a surface area of 1,964,375 km², extending either side of the Tropic of Cancer, between 32°42′N and 14°30′N of longitude. With an approximate triangular shape, the country reaches ca. 2,000 km of width in the North and only 200 km in the Isthmus of Tehuantepec in the South (*Morrone, 2019*). Mexico's territory includes two large peninsulas: Baja California in the North West and Yucatán in the South East. The "Sierra Madre Occidental" is the main mountain range of the country, stretching along the west coast. The "Sierra Madre Occidental" mountain range runs in the East and it is linked to the "Sierra Madre Oriental" in the South through the "Eje Volcánico Transversal". Finally, the "Sierra Madre del Sur" is found in the South, with a Northwest-Southeast direction, close to the Pacific coast (Fig. 1).

Occupying14th place in land area in the world, Mexico has the fourth richest biota overall, specifically ranking first for reptiles, third for mammals, fifth for vascular flora and amphibians, and eighth for birds, contributing, on average, to the 10% of the global richness of each taxon (*Espinosa et al., 2008*). Its wealth of ecosystems and its genetic diversity place this country in a privileged position in the world. This high biodiversity is explained by its great physiographic complexity and by its intricate geological and climatic history. The richness of species and endemism of each group are not uniform throughout the Mexican territory, but show geographic trends and discontinuities (*Espinosa et al., 2008*).

Tree definition and study limitations

Despite the existence of various tree definitions (*Fernald*, 1993; *Font Quer*, 1979; *Moreno*, 1984; *Sousa & Zárate*, 1983; *Rzedowski & Rzedowski*, 2001), in this work we used a broader definition, similar to that utilized in *Beech et al.* (2017), including all woody species showing a single conspicuous stem, which in the upper part produces branches that form a canopy. Our definition differs from that of *Beech et al.* (2017) by requiring height of at least 4 m, and DBH of at least 10 cm. Therefore, species of Arecaceae, Asparagaceae, and Cactaceae which complied with this definition were included as they are commonly referred to by local people as "árboles" (i.e., trees in Spanish), see Fig. 2 for some examples. Considering that the focus of this study was on native Mexican trees, we excluded exotic, cultivated and naturalized species. We only included species for which the status of tree was confirmed in Mexico by scientific literature records, herbarium specimens and lifetime field expertise

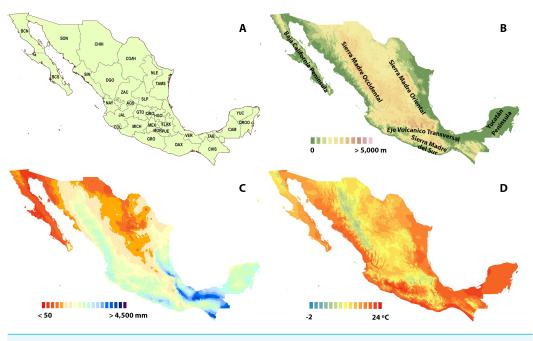


Figure 1 Study area. (A) States of Mexico, labelled with the official abbreviations. (B) Topographic map of Mexico, showing the elevation and the main five geographic features mentioned in the text. (C) Annual precipitation of Mexico (1910–2009). (D) Mean annual temperature of Mexico (1910–2009). Full-size DOI: 10.7717/peerj.9898/fig-1

of the Mexican taxonomists among the co-authors of this study. We excluded those species that are reported as trees outside Mexico, but that can be found only as shrubs in the country, as for example *Rauvolfia tetraphylla* L. (Apocynaceae) and *Piper amalago* L. (Piperaceae), which are reported as trees in Honduras and Puerto Rico, respectively, but only as shrubs in Mexico.

Species list

The list, similar to that in *Beech et al. (2017)*, was restricted to species level and therefore the infraspecific *taxa*, such as subspecies and varieties, were not included. Several bibliographic sources were consulted, including monographs and taxonomic revisions (*Borhidi, 2012*; *Fryxell, 1988*; *Pennington & Sarukhán, 2005*), following the taxonomic treatments proposed in the main floristic projects (e.g., Flora Novo-Galiciana, Flora Mesoamericana, Flora of Bajío, Flora of Guerrero, Flora of Jalisco, Flora of Valle de Tehuacán-Cuicatlán). Also, an online consultation was carried out of four databases: Tropicos (*Missouri Botanical Garden, 2020*), The World Information Network on Biodiversity (REMIB), The National Information System on Biodiversity (SNIB; *CONABIO, 2017*) and *The Plant List (2013)*. Herbarium specimens of the National Autonomous University of Mexico (MEXU) were consulted, as well as, electronically, those of the Arizona State University (http://www.swbiodiversity.org), Missouri Botanical Garden (MO; https://tropicos.org), New York Botanical Garden (NY; http://sweetgum.nybg.org/science/vh/), and the Smithsonian Institution (US; https://collections.nmnh.si.edu). To our knowledge, we did not leave out any important source that could contribute to the species list at this time.

PeerJ




Figure 2 Overal habits of the species included in the study. (A) *Ficus petiolaris* (Moraceae). (B) *Alsophila firma* (Cyatheaceae). (C) *Cephalocereus fulviceps* (Cactaceae). (D) *Beaucarnea gracilis* (Asparagaceae). (E) *Nolina parviflora* (Asparagaceae). (F) *Brahea dulcis* (Arecaceae). (G) *Yucca mixtecana* (Asparagaceae). (H) *Fouquieria purpusii* (Fouquieriaceae). (I) *Yucca periculosa* (Asparagaceae). (J) *Bursera simaruba* (Burseraceae). (K) *Pachycereus weberi* (Cactaceae) (L) *Pachycereus grandis* (Cactaceae). (M) *Quercus magnoliifolia* (Fagaceae). (N) *Vatairea lundellii* (Fabaceae). (O) *Pinus pseudostrobus* (Pinaceae). All pictures by Oswaldo Tellez, except for (M) and (O) by Cesar Miguel Talonia.

Full-size DOI: 10.7717/peerj.9898/fig-2

Species names were reconciled against Kew's Plants of the World Online (POWO; http://www.plantsoftheworldonline.org/) which was also used as reference for families and genera classification. The POWO reconciliation was run on 19 March 2019 for the vast

majority of the species (99%). For the few species that were not found in POWO we followed Tropicos (*Missouri Botanical Garden*, 2020) and Villaseñor (2016) except for two species (*Magnolia yajlachhi* and *Populus primaveralepensis*) described in 2019 (*Dominguez-Yescas* & Vázquez-García, 2019; Vázquez-García et al., 2019).

Species information

The endemic status of a species was extracted from the checklist of plant species of Mexico (Villaseñor, 2016) with few exceptions after verifying it with POWO (http://www.plantsoftheworldonline.org/) and Tropicos (*Missouri Botanical Garden, 2020*).

All available data on the threat status was extracted from The International Union for the Conservation of Nature (IUCN) Red List of Threatened SpeciesTM website (*IUCN, 2019*). For the analytical purposes of this study, according to the version 3.1 of the IUCN Red List Categories and Criteria (*IUCN, 2001*) species were considered "threatened" if listed as Critically Endangered (CR), Endangered (EN) or Vulnerable (VU). Threat status at national level was extracted from the "NORMA Oficial Mexicana NOM-059" (*Semarnat, 2010*). CITES (i.e., Convention on International Trade in Endangered Species) listing information for all plant species of Mexico was extracted from the Checklist of CITES species website (*UNEP-WCMC, 2019*).

Data of seed collections of Mexican native trees stored at the Fes-I Seed Bank and those duplicated at the RBG Kew's Millennium Seed Bank (MSB) was collated from the Fes-I seedbank (data updated at 07 September 2019) and Kew's MSB (data updated at 28 August 2019) databases.

Data of useful tree species is based on bibliography, databases, herbarium specimens, and websites, especially from "The World Agroforestry Centre (ICRAF)", which collate information from 23 other sites on agroforestry systems, and is available at http: //apps.worldagroforestry.org/products/switchboard/index.php/species_search/Acacia/. Furthermore, data was extracted from the "Millennium Seedbank collections" database (latest data download: 28 August 2019) for plant species in our species list. A species was considered "useful" when at least one material (e.g., human food) or non-material (e.g., cultural) use was recorded in any of the sources.

All information was linked using the full name of the taxa to the species list, in order to generate an attribute table representing all data for each species (see Appendix S1). Information linked to subspecific taxa was therefore not included

Spatial analysis

The majority of the tree species data and their occurrence records were obtained from the database of the National Biodiversity Information System (SNIB) of the National Commission for the Knowledge and Use of Biodiversity (*CONABIO*, 2017). This data, consisting of voucher information from herbarium specimens (called "georeferenced records" hereafter) was linked to the species list based on the species name, using the package "plyr" (*Wickham*, 2011) in R 3.3.3 (*R Core Team*, 2017). Initial data cleaning was performed in ArcMap 10.7 (Esri, Redlands, CA, USA) and R 3.3.3, deleting or fixing wrong

coordinates or dubious records: (1) most records reported for Mexico but with coordinates located in other countries or falling into the ocean were deleted, unless it was possible to fix coordinates from descriptions of collection localities (e.g., cases of inverted coordinates, where the Lat. had been indicated as Lon., or cases of Lon. lacking the negative sign); (2) all records with coordinates pointing to the Mexico's geographic centre (i.e., Lat. 23°N, Lon. 102°W) were deleted; (3) coordinates with a precision larger than 10 km (e.g., with only one decimal degree or without decimals) were manually inspected and deleted if dubious; and (4) all records falling outside the country's continental boundary (e.g., in the sea) but within 1 km of distance, were moved to the closest area inside the country's continental boundary. To reduce data redundancy, database normalisation was performed in R 3.3.3, by deleting duplicated records, standardising names and abbreviations of Mexican states, and species attributes. Because of the computational burden, a separate dataset was prepared for each variable.

A spatial grid layer was generated in R 3.3.3 with the package "raster" (*Hijmans, 2016*), using the Coordinate Reference System as the initial grid. Various grid cell resolutions were explored (i.e., with grid cell sizes of 10×10 km, 20×20 km, 25×25 km, 30×30 km and 50×50 km), considering computational time and response signal: grids with very fine resolution (e.g., 10×10 km) had too many empty cells, poor signal (e.g., very small hot spots difficult to see) and would take several days to compute, while very coarse resolution grids (e.g., 50×50 km) would not allow us to identify more precise geographic areas of interest. The overall patterns did not change among grids with different resolutions, therefore we decided to use a standard grid cell size of 25×25 km for all the maps. Richness measurements by state (choropleths) and by grid cell were computed with the R packages "rgdal" (Bivand, Keitt & Rowlingson, 2017), "raster", and "sp" (Bivand, Pebesma & Gomez-Rubio, 2013). Additional shapefiles for the general description of the study area and interpretation of the observed patterns were downloaded from the CONABIO "Geoportal del Sistema Nacional de Información sobre Biodiversidad": mean annual precipitation (Cuervo-Robayo et al., 2015a), mean annual temperature (Cuervo-Robayo et al., 2015b), municipal, state and private nature reserves (CONANP, 2017), and federal nature reserves (CONABIO, 2015). The natural protected areas were then plotted on a map of species richness of trees, allowing us to identify unprotected areas with high richness.

RESULTS

Tree species diversity and endemism

According to our work, Mexico is represented by 2,885 tree species, belonging to 612 genera and 128 families (see Appendix S1). About 51% of the tree species belong to just 10 families, with Fabaceae being the most represented family with 513 species, while the most represented genus is *Quercus* with 133 species (Table 1). Among the most represented taxa, there are "unusual trees" which complied with the tree definition used in this study, as for example columnar cacti (Cactaceae; tenth most represented family) and *Yucca* species (11th most represented genus). When analysing the endemic component (Table 1) almost half of these species (1,264, ca. 44%) are endemic to Mexico. About 60% of the endemic

 Table 1
 Most represented families and genera of tree species of Mexico. Values represent number of species and, in brackets, their percentage with respect to the total.

	Family (overall)	Number of species (%)	Family (endemic to Mexico)	Number of endemic species (%)	Genus (overall)	Number of species (%)	Genus (endemic to Mexico)	Number of species endemic to Mexico (%)
1	Fabaceae	513 (17.8)	Fabaceae	229 (18.1)	Quercus	133 (4.6)	Quercus	84 (6.6)
2	Rubiaceae	210 (7.3)	Rubiaceae	91 (7.2)	Bursera	85 (2.9)	Bursera	75 (5.9)
3	Fagaceae	134 (4.6)	Fagaceae	84 (6.6)	Lonchocarpus	79 (2.7)	Lonchocarpus	51 (4.03)
4	Lauraceae	131 (4.5)	Burseraceae	76 (6.0)	Eugenia	56 (1.9)	Ocotea	22 (1.7)
5	Malvaceae	112 (3.9)	Malvaceae	59 (4.7)	Pinus	45 (1.6)	Randia	21 (1.6)
6	Myrtaceae	92 (3.2)	Lauraceae	57 (4.5)	Ocotea	44 (1.5)	Eugenia	20 (1.6)
7	Burseraceae	90 (3.1)	Cactaceae	53 (4.2)	Inga	35 (1.2)	Magnolia	20 (1.6)
8	Euphorbiaceae	74 (2.6)	Euphorbiaceae	39 (3.1)	Arachnothryx	32 (1.1)	Arachnothryx	19 (1.5)
9	Rosaceae	60 (2.1)	Asparagaceae	37 (2.9)	Randia	30 (1.0)	Jatropha	16 (1.3)
10	Cactaceae	59 (2.0)	Rosaceae	31 (2.4)	Coccoloba	27 (0.9)	Pinus	16 (1.3)
11	Salicaceae	57 (2.0)	Rutaceae	26 (2.1)	Үисса	27 (0.9)	Үисса	16 (1.2)
12	Pinaceae	55 (1.9)	Anacardiaceae	25 (1.9)	Cordia	25 (0.9)	Aiouea	15 (1.0)
13	Asparagaceae	53 (1.8)	Myrtaceae	24 (1.9)	Ficus	25 (0.9)	Clethra	13 (1.0)
14	Rutaceae	53 (1.8)	Annonaceae	22 (1.7)	Magnolia	25 (0.9)	Stenocereus	13 (1.0)
15	Annonaceae	51 (1.8)	Malpighiaceae	22 (1.7)	Palicourea	23 (0.8)	Cephalocereus	12 (0.9)
16	Moraceae	43 (1.5)	Magnoliaceae	20 (1.6)	Prunus	23 (0.8)	Deppea	11 (0.9)
17	Sapotaceae	42 (1.5)	Pinaceae	20 (1.6)	Sideroxylon	23 (0.8)	Erythrina	11 (0.9)
18	Anacardiaceae	41 (1.4)	Salicaceae	16 (1.3)	Morisonia	22 (0.7)	Erythrostemon	11 (0.9)
19	Arecaceae	41 (1.4)	Arecaceae	14 (1.1)	Psychotria	22 (0.7)	Mimosa	11 (0.9)
20	Asteraceae Boraginaceae	41 (1.4)	Asteraceae, Boraginaceae, Primulaceae, Rhamnaceae	14 (1.1)	Aiouea	21 (0.7)	Bauhinia Brongniartia, Diospyros, Inga, Esenbeckia, Malpighia, Parathesis, Prunus	10 (0.8)

species are found in 10 families, which differ from the top 10 of the overall tree flora by the higher rank of Asparagaceae and the lower rank of Myrtaceae (Table 1), while *Quercus* is the richest genus even among endemic trees (84 species; Table 1).

Spatial distribution of richness and endemism

The spatial dataset contained 1,026,559 clean georeferenced records, corresponding to 128 families, 591 genera and 2,723 species (including 74 species with one record and 109 with two records), representing 94% of the total number of reported species. Details on the number of georeferenced records for species endemic to Mexico, threatened according to the IUCN, useful, banked and CITES listed species are reported in Table S1. We could not map spatial distributions for 162 species, either because georeferenced species had either coordinates pointing to the geographic centre of the country or falling far outside Mexico's

 Table 2
 Most represented families, genera and species of trees of Mexico in the spatial dataset. *Taxa* are sorted by number of georeferenced records.

Family	No. genera	No. Species	No. Records	Genera	No. Species	No. Records	Species	No. Records
Fagaceae	2	126	225,881	Quercus	125	225,842	Bursera simaruba	17,125
Fabaceae	86	483	138,080	Bursera	85	61,301	Quercus laeta	15,259
Burseraceae	3	90	63,382	Pinus	45	59,436	Quercus magnoliifolia	14,583
Pinaceae	4	54	63,309	Lysiloma	7	18,137	Quercus arizonica	13,291
Rubiaceae	46	201	34,040	Coccoloba	26	12,423	Quercus rugosa	12,200
Malvaceae	32	108	32,149	Lonchocarpus	77	10,638	Quercus sideroxyla	10,927
Arecaceae	13	33	22,619	Juniperus	15	10,134	Quercus crassifolia	10,001
Euphorbiaceae	19	70	22,481	Ficus	25	9,768	Quercus resinosa	9,877
Moraceae	10	42	19,946	Piscidia	4	9,216	Quercus obtusata	9,489
Polygonaceae	5	36	19,865	Cordia	24	9,198	Quercus castanea	9,400
Lauraceae	8	123	17,553	Arbutus	5	9,143	Lysiloma latisiliquum	9,317
Salicaceae	15	55	17,411	Thrinax	1	9,109	Thrinax radiata	9,109
Anacardiaceae	14	41	16,482	Guazuma	1	8,907	Guazuma ulmifolia	8,907
Sapindaceae	13	34	16,402	Croton	8	7,481	Piscidia piscipula	8,834
Cactaceae	13	57	16,254	Bauhinia	20	7,373	Arbutus xalapensis	7,669
Sapotaceae	5	38	14,959	Heliocarpus	9	6,914	Quercus grisea	7,609
Boraginaceae	5	39	13,519	Senna	14	6,822	Pinus durangensis	7,547
Myrtaceae	11	84	13,191	Eugenia	51	6,502	Quercus laurina	7,109
Ericaceae	5	13	13,104	Sabal	6	6,321	Juniperus deppeana	6,373
Meliaceae	4	21	12,955	Mimosa	16	6,139	Quercus eduardi	6,196

boundary and were deleted during the cleaning process), or because voucher specimens did not have sufficient information to georeference them accurately.

There is relative consistency between the diversity within the taxa and the number of georeferenced records, so that the richest families (Table 1) rank in the top most collected ones, and at the genus level, *Quercus* is the genus with more georeferenced records, with 12 species of this genus ranking in the top 20 with the highest number of mapped records (Table 2).

Georeferenced records of tree species cover most of the country but there are data gaps in the Sonoran and Chihuahuan desert regions in the North-East and North-West, respectively and in the areas corresponding to the southern part of the "Mesa del Norte" and the "Sierra de Órganos" in Durango and Zacatecas states and on the North-East border of San Luis Potosí (Fig. 3A). A higher density of georeferenced records was found in the three main mountain ranges (i.e., "Sierra Madre Occidental", "Sierra Madre Oriental" and "Sierra Madre del Sur"), the "Eje Volcánico Transversal" and the Yucatán Península, as also highlighted by the analysis by states (Fig. 3A and in-plot map).

When analysing species richness, the southern part of the country showed the highest values, with at least one peak of >400 species per 625 km² cell in the states of Veracruz and Chiapas and values >300 species per cell in Jalisco, Oaxaca, Querétaro and México (Fig. 3B). The same overall pattern was also detected when analysing genus and family

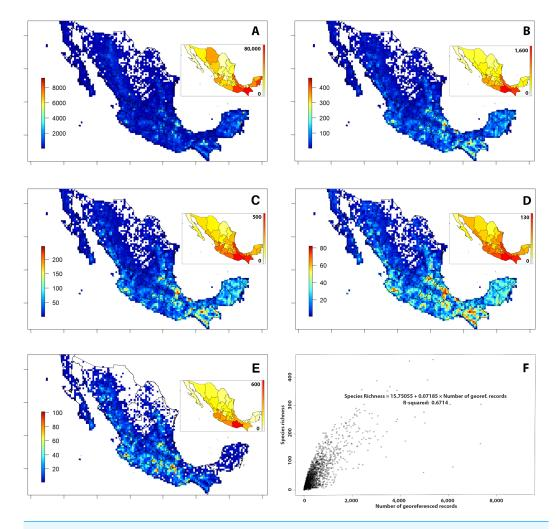


Figure 3 Spatial density and richness of trees from Mexico. (A) Density of records. (B) Species richness. (C) Genus richness. (D) Family richness. (E) Richness of species endemic to Mexico. (F) Correlation plot of georeferenced records versus spatial species richness, including equation of linear regression and R-squared. Bars on the left of maps A–E indicate the colour code for the records/taxa number of each cell. Grid cell size: 25×25 km; empty cells show 0-values of mapped records. Smaller maps in A–E show the same statistics calculated by Mexican state.

Full-size DOI: 10.7717/peerj.9898/fig-3

richness, although in these two measures values increased towards the northern regions through the two main mountain chains ("Sierra Madre Occidental" and "Sierra Madre Oriental") and towards the east in the Yucatán Península (Figs. 3C–3D).

The distribution patterns above described for overall species were also detected for the species endemic to Mexico, although they were less evident in the dry areas of the Chihuahua Desert, and in the Yucatán Península (Fig. 3E). Peaks of >80 endemic species per 625 km² cell were identified in Jalisco, Guerrero, Oaxaca, Puebla, Veracruz and Querétaro, (Fig. 3E).

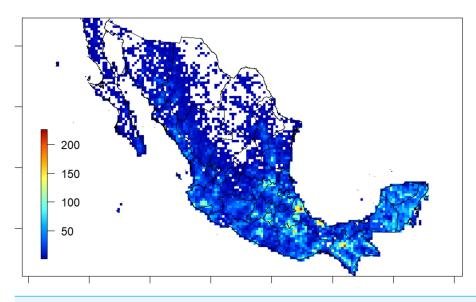


Figure 4 Spatial species richness of useful trees from Mexico. Bar on the left indicates the colour code for the number of species of each cell. Grid cell size: 25 × 25 km; empty cells show 0-values of mapped records. Full-size DOI: 10.7717/peerj.9898/fig-4

However, results show no clear spatial correlation (R-squared 0.6714) between the species richness and number of georeferenced records (Fig. 3F), implying that the most collected areas are not necessarily the richest ones.

Useful species

Almost seven hundred (674) species (ca. 23% of the total) were reported to have at least one material or non-material use and could therefore be identified as "useful plants" for the analysis of this study. Richness of useful trees (Fig. 4) followed the distribution pattern of overall tree species (Fig. 3B), with higher values in the southern region of the country than in the arid regions of the north, and towards north through the two main chains and east to the Yucatán Península, with peaks of species richness (>200 useful species per cell) in Veracruz and Chiapas (Fig. 4).

Conservation status

Around 33% of the tree species have been assessed so far for conservation status, either at global or at national level. In particular, 920 species (corresponding to 32%) have been assessed only in the IUCN Red List at global level, 29 species (1%) only by the NOM-059 at national level and another 44 species (1.5%) at both levels, leading to a total of 964 IUCN listed species, with 249 species reported as threatened (Table 3), and 73 nationally listed species (Table 3). In addition, 98 species (ca. 3.4%) are listed in the CITES annexes (Table 3).

The highest richness of CITES listed tree species was detected in the Tehuacán-Cuicatlán Valley (Fig. 5A). Threatened species followed the same distribution pattern as overall species richness (Fig. 3B), with higher values in the three main mountain chains and in the "Eje Volcánico Transversal". Five main peaks of threatened tree richness (>20 species per

 Table 3
 Conservation status assessments and listing in international protection catalogues for the tree

 species of Mexico. Values represent number of species and, in brackets, their percentage respect to the total.

The IUCN Red List of Threatened Species [™] (<i>IUCN</i> , 2019)	NORMA Oficial Mexicana NOM-059 (<i>Semarnat, 2010</i>)	Checklist of CITES species (<i>UNEP-WCMC</i> , 2019)
CR = 12 (0.42)	$P = 13 \ (0.48)$	Annex I = 3 (0.10)
EN = 113 (3.92)	A = 31 (1.07)	Annex II = 93 (3.20)
VU = 124 (4.31)	$\Pr = 29 (1.01)$	Annex II/NC = 1 (0.03)
NT = 27 (0.93)		Annex III = 1 (0.03)
LC = 643 (22.29)		
DD = 21 (0.73)		
$LR/cd = 3 (0.10)^*$		
$LR/nt = 4 (0.14)^*$		
$LR/lc = 17 (0.59)^*$		

Notes.

CR, Critically Endangered; EN, Endangered; VU, Vulnerable; NT, Not Threatened; LC, Least Concern; DD, Data Deficient; LR/cd, Lower Risk:Conservation Dependent; LR/nt, Lower Risk; LR/lc, Lower Risk:Least Concern. In bold the IUCN categories used to define a species as "threatened".

*IUCN categories according to the criteria version 2.3 (*IUCN*, 1994).

P, "En peligro de extinción", i.e., at the brink of extinction; A, "Amenazadas", i.e., threatened; and Pr, "Sujetas a proteccóin especial", i.e., to be subjected to special protection.

cell) were identified among the states of Veracruz, Chiapas, Oaxaca and Jalisco (Fig. 5B). Although no high values of threatened species were identified in the Yucatán Península, the whole area showed a quite homogenous presence of trees of threatened status (Fig. 5B), which were predominantly species non endemic to Mexico (Fig. 5C). Threatened useful trees did not differ in their distribution and richness pattern with respect to the overall threatened species patterns, with peaks in Veracruz and Chiapas (Fig. 5D).

Conservation actions currently in place

Regarding ex situ conservation through seedbanking, a total of 560 species (19% of the total) have been stored in the Fes-I seed bank of Mexico or Kew's Millennium Seed Bank in the UK (Table 4).

Seed-banked species followed the distribution pattern previously detected for overall species (Fig. 3B), with three peaks of high density of banked trees (>150 species per cell) in Puebla and Oaxaca (Tehuacán-Cuicatlán Valley), Veracruz and Chiapas (Fig. 6A). The Tehuacán-Cuicatlán Valley was an early priority for ex situ conservation by Fes-I and therefore has high density of banked trees, even when considering trees endemic to Mexico (peak of >60 species per cell) (Fig. 6B). The distribution patterns of banked useful trees (Fig. 6C) followed that of the overall banked species (see Fig. 6A). The spatial analysis of banked threatened trees highlighted how in the Yucatán Península, there is a homogeneous cover of threatened, although non endemic to Mexico, species (see Fig. 5B). However very few species have been banked in this region (Fig. 6D), highlighting a collection gap.

When overlapping the species richness layer with all the protected areas, it is possible to see two large and species-rich areas with few or no protected areas: one in Veracruz and the other in Chiapas (Fig. 7).

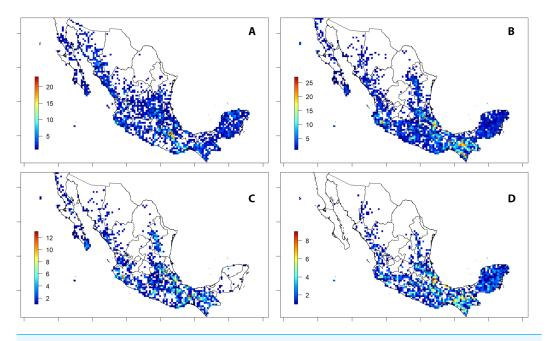


Figure 5 Spatial species richness and conservation risk. (A) Trees listed in CITES I, II or III. (B) Threatened trees (IUCN: VU, EN, or CR). (C) IUCN threatened and endemic to Mexico trees. (D) IUCN threatened and useful trees. Bars indicate the colour code for the species number of each cell. Grid cell size: 25 × 25 km; empty cells show 0-values of mapped records.

Full-size DOI: 10.7717/peerj.9898/fig-5

Table 4Tree species banked in country and at Kew's MSB. Values represent the number of species and,in brackets, their percentage with respect to the total. Threatened species are those listed as CR (CriticallyEndangered), EN (Endangered) or VU (Vulnerable), according to *IUCN (2019)*.

Category (Total)	Banked in country (Fes-I Seed bank)	Banked in country and duplicated in the UK (Kew's MSB)	Total of tree species banked
Overall (2885)	493 (17.1)	425 (14.7)	560 (19.4)
Endemic to Mexico (1264)	168 (14.1)	144 (11.4)	197 (15.6)
Useful plants (674)	310 (45.7)	2909 (43.0)	341 (50.6)
Threatened species (249)	25 (10.0)	17 (6.8)	25 (10.0)

DISCUSSION

Generating a comprehensive catalogue for the Mexican native trees has been a national objective for many years, but never fully accomplished, mainly due to an unsatisfactory knowledge of the national flora and the difficulty of synthesizing scattered information (Villaseñor, 2016). A big step forward was made by the publication of the checklist of the native vascular plants of Mexico (Villaseñor, 2016). However, this catalogue did not provide information on the growth form of the listed species, leaving unanswered the question of how many of those were trees. An answer to this question was recently provided by the "GlobalTreeSearch" initiative of the Botanic Gardens Conservation International (BGCI), which documented of the world's known trees and their country level distributions,

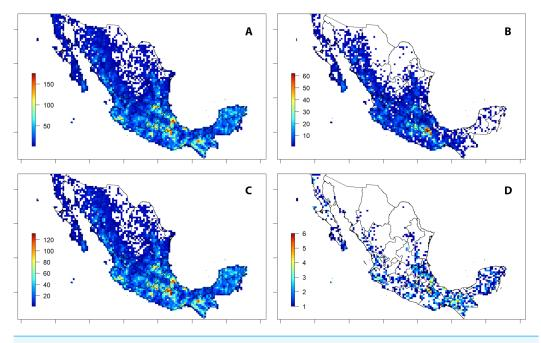


Figure 6 Spatial species richness and seed-banking preservation. (A) Banked species of trees either at the MSB or FES-I. (B) Banked treespecies endemic to Mexico. (C) Banked useful species of trees. (D) Banked threatened species of trees. Bars indicate the colour code for the species number of each cell. Grid cell size: 25×25 km; empty cells show 0-values of mapped records.

Full-size 🖾 DOI: 10.7717/peerj.9898/fig-6

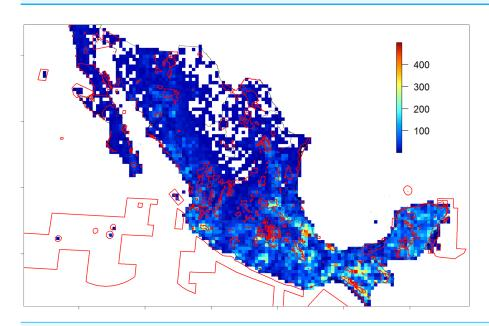


Figure 7 Spatial species richness and in-situ conservation. Purple polygons identify the protected areas; bars indicate the colour code for the species number of each cell. Grid cell size: 25×25 km; empty cells show 0-values of mapped records.

Full-size DOI: 10.7717/peerj.9898/fig-7

including Mexico (*Beech et al., 2017*). In this paper, we present a comprehensive catalogue of native tree species of Mexico, integrated with analysis of their distribution, conservation status and material and non-material uses at country level. The number of recognized trees presented in this work (2885 species) represents ca. 13% of the whole native vascular flora of Mexico (ca. 23,000 species; Villaseñor, 2016; *Ulloa Ulloa et al., 2017*), in line with their proportion at global level (ca. 15%; *Beech et al., 2017*; *Willis, 2017*).

Fabaceae is the family with the highest number of tree species in Mexico (see Table 1). This is not surprising, considering that, after Asteraceae, it is the second most represented plant family in the country (1,903 species; Villaseñor, 2016) and, globally, the one with the highest number of tree species (5,405 species; *Beech et al., 2017*). The mountain regions of Mexico represent one of the two global centres of diversity of the genus *Quercus (Valencia Avalos, 2004)*, as also confirmed in this work, with *Quercus* being the genus with the highest number of Mexican tree species overall and among tree species (see Table 1). At the same time, *Bursera* is a species-rich genus of woody plants whose distribution is limited to the Mesoamerican and Caribbean regions (*Espinosa, Llorente & Morrone, 2006*), as also confirmed in this study, where it occupies second place in the number of trees overall and of trees endemic to the country (see Table 1). Considering "unusual trees", Mexico hosts ca. 60% of all *Yucca* species (Asparagaceae; *García-Mendoza & Galván, 1995*), as well as the highest species richness and endemism rate of Cactaceae (*Hernández & Godínez, 1994*).

When considering the whole vascular flora of Mexico, ca. half of the species are endemic to the country (*Ulloa Ulloa et al., 2017*; Villaseñor, 2016). This high value is reflected by the proportion of endemic species among trees, highlighting their contribution to the overall endemic flora of Mexico.

The spatial analysis carried out in this study for tree species, confirmed the same distribution patterns of the overall vascular flora at species, genus, and family level, with peaks of high tree diversity in the states of Veracruz, Oaxaca, and Chiapas in the South of Mexico and (at species level only) Jalisco state in the western part of the country (Villaseñor, 2016). The highest plant species richness in Mexico is associated with regions of high rainfall and temperatures (Villaseñor & Ortiz, 2014), as previously reported for specific taxonomic groups such as gymnosperms (Contreras-Medina & Luna-Vega, 2007) and grasses (Dávila-Aranda, Lira & Valdés-Reyna, 2004). The distribution pattern detected in this study with a tree diversity gradient from the South to the North of the country at species, genus, and family level, might reflect the contact between the Nearctic and Neotropical biogeographic realms, known as the Mexican Transition Zone (*Halffter, 1987*; Villaseñor, 2016). However, there are some states of central Mexico breaking from this gradual shift of richness, particularly from the western region formerly known as Nueva Galicia (i.e., Aguascalientes, Colima, Jalisco, Nayarit, and Zacatecas states; McVaugh, 1974; McVaugh, 1983; McVaugh, 1984; McVaugh, 1987; McVaugh, 1992), as confirmed by the peak of species richness identified in this study for trees in Jalisco.

Low levels of tree richness have also been detected for the two main peninsulas (Baja California and Yucatán), as previously reported for the whole vascular flora (Villaseñor, 2016), likely due to a "peninsular effect" (*Gaston & Williams, 1996*). However, although the taxonomic and floristic knowledge of vascular plants in northern Mexico present relevant

advances (*González-Elizondo et al., 2017*), it still needs to be confirmed if the low diversity detected in the northern regions (Villaseñor, 2016) results from an incomplete taxonomic and floristic knowledge in these states.

Species endemic to the country are widespread throughout Mexico, probably in a differential response to environmental, historical and genetic factors (*Rzedowski, 1991*). The overall tree species richness correlated with the distribution of trees endemic to the country, with four out of the six peaks of endemic species richness (in Jalisco, Puebla, Veracruz, and Querétaro; Figs. 3B–3E) overlapping with those of overall species richness. These six peaks are all included in the areas of Mexican endemism of red oaks (*Torres Miranda, Luna-Vega & Oyama, 2013*); excluding the state of Veracruz, in that of the genus *Bursera* (*Gámez et al., 2014*); and of gymnosperms in the states of Oaxaca and Veracruz (*Contreras-Medina & Luna-Vega, 2007*).

Nearly 5,000 to 7,000 plant species are reported to have at least one material or nonmaterial use in Mexico (*Casas, Viveros & Caballero, 1994*). Therefore, trees, with ca. 700 useful species, represent 10–14% of the useful flora of the country, almost in line with their proportion in the whole vascular flora (see section 3.1). Their distribution follows that of the overall tree species. This is not surprising, considering the complex forms of interactions developed between plants and human groups inhabiting the Mexican territory through a rich cultural history >of over 10,000 years (*MacNeish, 1992*). In addition, the two peaks of useful species richness identified in Veracruz and Oaxaca states (see Fig. 4), correspond to the two areas with the highest diversity of current territories of indigenous people in the country (*Sarukhán et al., 2010*).

At the global level, ca. 37,000 conservation assessments of vascular plant species have been carried out and published in the IUCN Red List (*IUCN*, 2019), representing only around 9.5% of all the world's plants (*Willis*, 2017). The percentage of the Mexican vascular flora assessed in the IUCN Red List for Mexico (ca. 2,600 species of the ca. 23,000, i.e., ca. 11%) is in line with the figures at global level (*IUCN*, 2019; Villaseñor, 2016). However, this percentage increases to ca. 33% when considering only native trees. The highest proportion of conservation assessments identified for trees is likely to be due to the strong bias in the Red List towards threatened tree species (*Oldfield*, *Lusty & MacKinven*, 1998) and to the recent redlisting efforts of BGCI's Global Trees Campaign (https://globaltrees.org/threatened-trees/red-list/).

The peak of CITES listed tree species richness found in the Tehuacán-Cuicatlán Valley can be explained considering that this area has the highest concentration of columnar cacti in the world, which has led to its declaration as Biosphere Reserve in 2012 (http: //www.unesco.org/new/en/natural-sciences/environment/ecological-sciences/biosphere-reserves/latin-america-and-the-caribbean/mexico/tehuacan-cuicatlan/). In addition, the findings of this study showed that ca. 60% of the Mexican trees listed in CITES are cacti (Appendix S1). Richness of threatened species was similar to that of the trees endemic to Mexico, with peaks coinciding with those of the overall and endemic tree species richness. Geographic range and population size constitute the main criteria to assess a species in IUCN Red List Categories (*IUCN, 2001*), so it is not surprising that 65% of the threatened

tree species are endemic to the country (Appendix S1), i.e., with a relatively narrower distribution compared to the widespread ones.

In order to be effective, in situ and ex situ conservation measures need to complement each other. To date, seeds of ca. 17% of the Mexican trees are stored in *ex situ* facilities for long term conservation under internationally recognized standards (*Liu et al., 2018*). Although this figure is limited to the seedlots stored in Mexico at the Fes-I UNAM seed bank and duplicated at the RBG Kew's MSB in the UK, we believe that it represents a good estimate, due to the continuous joint conservation efforts carried out in Mexico by these two institutions in the last 15 years (*León-Lobos et al., 2012; Rodríguez-Arévalo et al., 2017*). However, there does appear to be a biased geographical focus (see Fig. 6), with efforts previously concentrated in the Tehuacán-Cuicatlán Valley (*Rodríguez-Arévalo et al., 2017*).

The success of future ex situ conservation efforts might be jeopardized by the seed physiological responses of tree species to desiccation and therefore their ability to be stored under traditional seed banking techniques. Information on the seed biology (storage and germination) of tree species is sparse beyond the main species of interest to commercial forestry and detailed studies of the storage biology of desiccation tolerant tree seeds are uncommon (*Pritchard et al., 2014*). Therefore, a screening programme of native trees of Mexico, by using the "100-seed test" (*Pritchard et al., 2004*), could help to assess their seed desiccation responses as was recently conducted for the trees of the Caribbean region (*Mattana et al., 2020*).

The national system of protected areas covers most of the peaks of tree species richness identified in this study, except for the ones in the states of Veracruz and Chiapas (see Fig. 7), suggesting a potentially satisfactory level of in situ conservation for tree species in Mexico. However, even if the distribution of a species is included within the limits of a protected area, this does not guarantee that the management of that species is in place, due to resource and lack of knowledge. In particular, in many protected areas, people still depend on biodiversity, as well as agricultural and cattle products for their livelihoods, and these activities are not always managed (*Pérez-Solano & Mandujano, 2018*; *Vallejo et al., 2018*). However, some protected areas offer ecotourist programmes, with examples of government support for habitat restoration and sustainable management initiatives, including in the project PROCODES 2020 (http://www.gob.mx/conanp/acciones-y-programas/programa-para-el-desarrollo-sostenible-procodes-2020) and as reported in *Segura-Warnholtz (2014*).

In addition, the role that the system of protected areas can play in the future, due to climate change and its effect on plant distributions, needs to be assessed (*Lira, Téllez & Dávila, 2009*). The two areas with high richness of tree species identified in the states of Veracruz and Chiapas, which are not currently included in the system of national protected areas, represent two priority areas for tree conservation in Mexico, where integrated in situ and ex situ conservation efforts should be focused and information used to support reforestation and livelihoods programs.

CONCLUSIONS

The catalogue presented in this study constitutes a key milestone towards the better understanding, conservation and management of the Mexican native tree flora. This is relevant not only from a scientific point of view, but also environmentally, economically and socially, considering the significant potential uses that trees have in restoration/reforestation programmes. In addition, it provides pivotal information for planning in situ and ex situ conservation actions focused on trees, their ecosystems and ecosystem services and for the benefits that people derive from trees in terms of livelihoods, food security and human health.

ACKNOWLEDGEMENTS

We are grateful to CONABIO for their help for obtaining and making use of the valuable biodiversity database that is freely available (http://www.conabio.gob.mx/informacion/gis/). Lilia García, Hiram Rodarte, and Armando Ponce (Fes-I UNAM). Rob Turner (RBG Kew) helped with taxonomic reconciliation and Udayangani Liu and Tiziana Cossu (RBG Kew) with data collection. Prof. Katherine J. Willis (RBG Kew) contributed to the initial idea and development of a first version of the manuscript, providing helpful advice. Anisha Dayaram, Barend Grobler and a third anonymous reviewer made valuable contributions that improved the manuscript.

ADDITIONAL INFORMATION AND DECLARATIONS

Funding

This study has been funded by the Garfield Weston Foundation, as part of the Global Tree Seed Bank Project, managed by the Royal Botanic Gardens, Kew and, for the DGAPA-PAPIIT-UNAM program, by the project Diversity and geographic-environmental distribution of trees in Mexico (IN-225916). CONABIO provided financial support with three grants related to the study of Mexican Plants (projects JM002, JM009 and JM010). Efisio Mattana is supported by the Future Leaders Fellowship Diversity and Livelihoods of the Royal Botanic Gardens, Kew. The funders had no role in study design, data collection and analysis, decision to publish, or preparation of the manuscript.

Grant Disclosures

The following grant information was disclosed by the authors: Garfield Weston Foundation, as part of the Global Tree Seed Bank Project, managed by the Royal Botanic Gardens, Kew. Diversity and geographic-environmental distribution of trees in Mexico: IN-225916.

CONABIO: JM002, JM009, JM010.

Competing Interests

The authors declare there are no competing interests.

Author Contributions

• Oswaldo Tellez conceived and designed the experiments, performed the experiments, analyzed the data, authored or reviewed drafts of the paper, and approved the final draft.

- Efisio Mattana conceived and designed the experiments, performed the experiments, analyzed the data, prepared figures and/or tables, authored or reviewed drafts of the paper, and approved the final draft.
- Mauricio Diazgranados and Elena Castillo-Lorenzo performed the experiments, analyzed the data, prepared figures and/or tables, authored or reviewed drafts of the paper, and approved the final draft.
- Nicola Kühn performed the experiments, analyzed the data, authored or reviewed drafts of the paper, and approved the final draft.
- Rafael Lira, Leobardo Montes-Leyva, Isela Rodriguez, Cesar Mateo Flores Ortiz and Michael Way performed the experiments, authored or reviewed drafts of the paper, and approved the final draft.
- Patricia Dávila conceived and designed the experiments, authored or reviewed drafts of the paper, and approved the final draft.
- Tiziana Ulian conceived and designed the experiments, authored or reviewed drafts of the paper, acquired the funds and provided resources, and approved the final draft.

Data Availability

The following information was supplied regarding data availability:

The catalogue of trees of Mexico with information on endemicity, uses and conservation status and the R code that was used to analyse the data are available as Supplementary Files.

The spatial data were collected from CONABIO and are available at Figshare: Tellez, Oswaldo; Mattana, Efisio; Diazgranados, Mauricio; Kühn, Nicola; Castillo-Lorenzo, Elena; Lira, Rafael; et al. (2020): Native trees of Mexico: diversity, distribution, uses and conservation (datasets used for spatial analyses). figshare. Dataset. https: //doi.org/10.6084/m9.figshare.12745931.v1.

Supplemental Information

Supplemental information for this article can be found online at http://dx.doi.org/10.7717/ peerj.9898#supplemental-information.

REFERENCES

Barwick M. 2004. *Tropical & subtropical trees: an encyclopedia*. Portland: Timber Press. Beech E, Rivers M, Oldfield S, Smith P. 2017. GlobalTreeSearch: the first complete global

database of tree species and country distribution. *Journal of Sustainable Forestry* **36(5)**:454–489 DOI 10.1080/10549811.2017.1310049.

- **Bivand RS, Keitt T, Rowlingson B. 2017.** rgdal: bindings for the geospatial data abstraction library. R package version 1.2-8. *Available at https://CRAN.R-project.org/ package=rgdal* (accessed on 7 November 2017).
- **Bivand RS, Pebesma E, Gomez-Rubio V. 2013.** Applied spatial data analysis with R. Second edition. *Available at http://www.asdar-book.org/* (accessed on 07 November 2017).
- **Borhidi A. 2012.** *Rubiáceas de México*. Budapest: Budapest Editorial de la Academia de Ciencias de Hungría, Akadémiai kiadó.

- **Casas A, Viveros JL, Caballero J. 1994.** *Etnobotánica Mixteca: sociedad, recursos naturales y subsistencia en la Montaña de Guerrero.* Mexico City: Consejo Nacional Para la Cultura y las Artes/Instituto Nacional Indigenista.
- **Convention on Biological Diversity. 2002.** *Global strategy for plant conservation.* Montreal: The Secretariat of the Convention on Biological Diversity.
- **CONABIO. 2015.** Áreas Naturales Protegidas Estatales, Municipales, Ejidales y Privadas de México. *Available at http://www.conabio.gob.mx/informacion/gis/* (accessed on 7 November 2017).
- **CONABIO. 2017.** Sistema Nacional de Información sobre Biodiversidad. Comisión Nacional para el Conocimiento y Uso de la Biodiversidad, México. *Available at http://www.conabio.gob.mx/institucion/snib/doctos/acerca.html* (accessed on 6 June 2017).
- **CONABIO, CONANP, TNC. 2012.** Pronatura. Sitios prioritarios terrestres para la conservación de la biodiversidad. Comisión Nacional para el Conocimiento y Uso de la Biodiversidad (CONABIO), Comisión Nacional de Áreas Naturales Protegidas (CONANP), The Nature Conservancy—Programa México (TNC). *Available at http://www.conabio.gob.mx/informacion/gis/* (accessed on 6 June 2017).
- **CONANP. 2017.** Áreas naturales protegidas federales de México. Mayo 2017. Edición: 1. *Available at http://www.conabio.gob.mx/informacion/gis/* (accessed on 6 June 2017).
- **Contreras-Medina R, Luna-Vega I. 2007.** Species richness, endemism and conservation of Mexican gymnosperms. *Biodiversity and Conservation* **16**:1803–1821 DOI 10.1007/s10531-006-9072-3.
- Cuervo-Robayo AP, Téllez-Valdés O, Gómez-Albores MA, Venegas-Barrera CS, Manjarrez J, Martínez-Meyer E. 2015a. Precipitación anual en México (1910-2009). Catálogo de metadatos geográficos. *Available at http://www.conabio.gob.mx/ informacion/gis/* (accessed on 6 June 2017).
- Cuervo-Robayo AP, Téllez-Valdés O, Gómez-Albores MA, Venegas-Barrera CS, Manjarrez J, Martínez-Meyer E. 2015b. Temperatura media anual en México (1910-2009). Catálogo de metadatos geográficos. *Available at http://www.conabio.gob.mx/ informacion/gis/* (accessed on 6 June 2017).
- Dávila-Aranda P, Lira R, Valdés-Reyna J. 2004. Endemic species of grasses in Mexico: a phytogeographic approach. *Biodiversity and Conservation* 13:1101–1121 DOI 10.1023/B:BIOC.0000018147.54695.b3.
- **Dominguez-Yescas R, Vázquez-García JA. 2019.** Flower of the heart, *Magnolia yajlachhi* (subsect. *Talauma*, Magnoliaceae), a new species of ceremonial, medicinal, conservation and nurse tree relevance in the Zapotec culture, Sierra Norte de Oaxaca, Mexico. *Phytotaxa* **393(1)**:21–34 DOI 10.11646/phytotaxa.393.1.2.
- Espinosa D, Llorente J, Morrone JJ. 2006. Historical biogeographical patterns of the species *Bursera* (Burseraceae) and their taxonomic implications. *Journal of Biogeography* 33:1945–1958 DOI 10.1111/j.1365-2699.2006.01566.x.
- Espinosa D, Ocegueda S, Aguilar-Zuñiga C, Flores-Villela O, Llorente-Busquets J. 2008. El conocimiento biogeográfico de las especies y su regionalización natural.

In: Soberón J, Halffter G, Llorente-Bousquets J, eds. *Capital Natural de México I: Conocimiento actual de la Biodiversidad*. México: Conabio, 33–65.

Food and Agriculture Organization of the United Nations (FAO). 2010. Global forest resources assessment, 2010. Main report. FAO Forestry Paper 163. *Available at http://www.fao.org/forestry/fra/fra2010/en/* (accessed on 13 January 2018).

- **Food and Agriculture Organization of the United Nations (FAO). 2014.** *The state of the world's forest genetic resources.* Rome: FAO.
- **Farjon A. 1990.** *Pinaceae: drawings and descriptions of the genera abies, cedrus, pseudolarix, keteleeria, nothotsuga, tsuga, cathaya, pseudotsuga, larix and picea.* Königstein: Koeltz Scientific Books.
- **Farjon A. 2001.** *World Checklist and Bibliography of Conifers.* London: The Royal Botanic Gardens, Kew.
- **Farjon A. 2005.** *A monograph of Cupressaceae and Sciadopitys.* London: The Royal Botanic Gardens, Kew.
- **Farjon A, Pérez de la Rosa JA, Styles BT. 1997.** *A field guide to the Pines of Mexico and Central America.* London: The Royal Botanic Gardens, Kew.
- Felger RS, Johnson MB, Wilson MF. 2001. *The trees of Sonora, Mexico*. Oxford: Oxford University Press.
- Fernald ML. 1993. *Gray's Manual of Botany. Illustrated*, eighth ed. Portland: Dioscorides Press.
- Font Quer. 1979. Diccionario de Botánica. Barcelona: Editorial Labor.
- **Fryxell PA. 1988.** *Malvaceae of Mexico. Systematic Botany Monographs, 25.* Laramie: American Society of Plant Taxonomists.
- Gámez N, Escalante T, Espinosa D, Eguiarte LE, Morrone JJ. 2014. Temporal dynamics of areas of endemism under climate change: a case study of Mexican *Bursera* (Burseraceae). *Journal of Biogeography* **41**:871–881 DOI 10.1111/jbi.12249.
- **García-Mendoza A, Galván R. 1995.** Riqueza de las familias Agavaceae y Nolinaceae en Mexico. *Boletín de la Sociedad Botánica de México* **56**:7–24 DOI 10.17129/botsci.1461.
- **Gaston KJ, Williams PH. 1996.** Spatial patterns in taxonomic diversity. In: Gaston KJ, ed. *Biodiversity, a biology of numbers and difference*. Oxford: Blackwell Science Ltd, 202–209.
- GlobalTreeSearch. 2019. GlobalTreeSearch 1.3, 2019 (20/06/2019). Available at https: //tools.bgci.org/global_tree_search.php (accessed on 11 November 2019) DOI 10.13140/RG.2.2.36748.36487.
- González-Elizondo MS, González-Elizondo M, López-Enríquez IL, Tena-Flores JA, González-Gallegos JG, Ruacho-González L, Melgoza-Castillo A, Villarreal-Quintanilla JA, Estrada-Castillón AE. 2017. Diagnostico del conocimiento taxonómico y florístico de las plantas vasculares del norte de México. *Botanical Sciences* 95(4):760–779 DOI 10.17129/botsci.1865.
- Halffter G. 1987. Biogeography of the montane entomofauna of Mexico and Central America. *Annual Review of Entomology* 32:95–114 DOI 10.1146/annurev.en.32.010187.000523.

- Hernández HM, Godínez H. 1994. Contribucion al conocimiento de las cactáceas mexicanas amenazadas. *Acta Botanica Mexicana* 26:33–52.
- Hijmans RJ. 2016. raster: geographic data analysis and modeling. R package version 2.5-8. Available at https://CRAN.R-project.org/package=raster (accessed on 6 November 2017).
- **Ibarra-Manríquez G, Sinaca S. 1995.** Lista florística comentada de la Estación de Biología Tropical Los Tuxtlas, Veracruz, México. *Revista de Biologia Tropical* **43**:75–115.
- **Ibarra-Manríquez G, Villaseñor JL, Durán-García R. 1995.** Riqueza de especies y endemismo del componente arbóreo de la Península de Yucatán, México. *Boletín de la Sociedad Botánica de México* **57**:49–77.
- **Iriondo JM, Pérez C. 1999.** Propagation from seeds and seed preservation. In: Bowes BG, ed. *A colour atlas of plant propagation and conservation*. London: Manson Publishing, 46–57.
- **IUCN. 1994.** *IUCN Red List Categories. Prepared by the IUCN Species Survival Commission.* Gland: IUCN.
- IUCN. 2001. IUCN Red List Categories and Criteria: Version 3.1. Gland: IUCN.
- **IUCN. 2019.** The IUCN Red List of Threatened Species. Version 2019-2. *Available at http://www.iucnredlist.org* (accessed on 6 August 2019).
- León-Lobos P, Way M, Davila Aranda P, Lima-Junior M. 2012. The role of ex situ seed banks in the conservation of plant diversity and in ecological restoration in Latin America. *Plant Ecology and Diversity* 5(2):245–258 DOI 10.1080/17550874.2012.713402.
- Li D-Z, Pritchard HW. 2009. The science and economics of ex situ plant conservation. *Trends in Plant Science* 14:614–621 DOI 10.1016/j.tplants.2009.09.005.
- Lira R, Téllez O, Dávila P. 2009. The effects of climate change on the geographic distribution of Mexican wild relatives of domesticated Cucurbitaceae. *Genetic Resources and Crop Evolution* 56:691–703 DOI 10.1007/s10722-008-9394-y.
- Liu U, Breman E, Cossu TA, Kenney S. 2018. The conservation value of germplasm stored at the Millennium Seed Bank, Royal Botanic Gardens, Kew, UK. *Biodiversity and Conservation* 27(6):1347–1386 DOI 10.1007/s10531-018-1497-y.
- MacNeish RS. 1992. *The origins of agriculture and settled life*. Norman: University of Oklahoma Press.
- Mattana E, Peguero B, Di Sacco A, Agramonte W, Encarnación Castillo WR, Jiménez F, Clase T, Pritchard HW, Gómez-Barreiro P, Castillo-Lorenzo E, Terrero Encarnación M, Way MJ, García R, Ulian T. 2020. Assessing seed desiccation responses of native trees in the Caribbean. *New Forests* 51:705–721 DOI 10.1007/s11056-019-09753-6.
- McVaugh R. 1974. Fagaceae, Flora Novo-Galiciana 1. *Contributions of the University of Michigan Herbarium* 12(3):1–93.
- McVaugh R. 1983. Ochnaceae to Loasaceae. Flora Novo-Galiciana. A descriptive Account of the vascular plants of Western Mexico. 3. Ann Arbor: University of Michigan Press.
- McVaugh R. 1984. Compositae. Flora Novo-Galiciana. A descriptive account of the vascular plants of Western Mexico. 12. Ann Arbor: University of Michigan Press.

- McVaugh R. 1987. Leguminosae. Flora Novo-Galiciana. A descriptive account of the vascular plants of Western Mexico. 5. Ann Arbor: University of Michigan Press.
- McVaugh R. 1992. *Gymnosperms and Pteridophytes. Flora Novo-Galiciana. A descriptive account of the vascular plants of Western Mexico.* 13. Ann Arbor: University of Michigan Press.
- Millennium Ecosystem Assessment. 2005. *Ecosystems and human well-being: current state and trends*. Washington: Island Press.
- Moreno NP. 1984. Glosario Botánico Ilustrado. Xalapa: INIREB.
- Missouri Botanical Garden. 2020. Tropicos.org. Missouri Botanical Garden. Available at http://www.tropicos.org (accessed on 16 January 2020).
- Morrone JJ. 2019. Regionalización biogeográfica y evolución biótica de México: encrucijada de la biodiversidad del Nuevo Mundo. *Revista mexicana de biodiversidad* 90:e902980 DOI 10.22201/ib.20078706e.2019.90.2980.
- Mounce R, Smith P, Brockington S. 2017. Ex situ conservation of plant diversity in the world's botanic gardens. *Nature Plants* 3:795–802 DOI 10.1038/s41477-017-0019-3.
- Oldfield SF. 2009. Botanic gardens and the conservation of tree species. *Trends in Plant Science* 14(11):581–583 DOI 10.1016/j.tplants.2009.08.013.
- **Oldfield S, Lusty C, MacKinven A. 1998.** *The world list of threatened trees.* Gland: IUCN World Conservation Press.
- **Pennington TD, Sarukhán J. 2005.** *Árboles tropicales de México. Manual para la identificación de las principales especies.* Mexico DF: Fondo de Cultura Económica.
- Pérez-Solano LA, Mandujano S. 2018. Radiotelemetría GPS: Aplicación en el monitoreo de ganado caprino en la reserva de la Biosfera Tehuacán-Cuicatlá, Oaxaca, México. *Agroproductividad* 11(10):63–69 DOI 10.32854/agrop.v11i10.1246.
- Pritchard HW, Moat JF, Ferraz JBS, Marks TR, Camargo JLC, Nadarajan J, Ferraz IDK. 2014. Innovative approaches to the preservation of forest trees. *Forest Ecology and Management* 333(1):88–98 DOI 10.1016/j.foreco.2014.08.012.
- Pritchard HW, Wood CB, Hodges SR, Vautier HJ. 2004. 100-seed test for desiccation tolerance and germination: a case study on eight tropical palm species. *Seed Science and Technology* 32(2):393–403 DOI 10.15258/sst.2004.32.2.11.
- **R Core Team. 2017.** R: A language and environment for statistical computing. Vienna: R Foundation for Statistical Computing. *Available at https://www.R-project.org/* (accessed on 5 November 2017).
- Ricker M, Hernández HM. 2010. Tree and tree-like species of Mexico: gymnosperms, Monocotyledons, and tree ferns. *Revista Mexicana de Biodiversidad* 81:27–38.
- Ricker M, Hernández HM, Sousa M, Ochoterena H. 2013. Especies arbóreas y arborescentes de México: Asteraceae, Leguminosae y Rubiaceae. *Revista Mexicana de Biodiversidad* 84(2):439–470 DOI 10.7550/rmb.32013.
- Rodríguez-Arévalo I, Mattana E, García L, Liu U, Lira R, Dávila P, Hudson A, Pritchard HW, Ulian T. 2017. Conserving seeds of useful wild plants in Mexico: main issues and recommendations. *Genetic Resources and Crop Evolution* **64**(6):1141–1190 DOI 10.1007/s10722-016-0427-7.

- **Rzedowski GC, Rzedowski J. 2001.** *Flora Fanerogámica del Valle de México*. second edn. Mexico City: Instituto de Ecología A.C. y CONABIO.
- **Rzedowski J. 1991.** El endemismo en la flora fanerogámica mexicana: una apreciación analítica preliminar. *Acta Botanica Mexicana* **15**:47–64.
- Sarukhán J, Carabias J, Koleff P, Soberón J, Dirzo R, Llorente-Bousquets J, Halffter G, González R, March I, Mohar A, Anta S, De la Maza J. 2010. Natural capital of Mexico. Synopsis: current knowledge, evaluation, and prospects for sustainability. Mexico City: CONABIO.
- Segura-Warnholtz G. 2014. Quince años de políticas públicas para la acción colectiva en comunidades forestales. *Revista Mexicana de Sociología* 76:105–135.
- Semarnat. 2010. Norma Oficial Mexicana NOM-059-SEMARNAT-2010. Protección ambiental-especies nativas de México de flora y fauna silvestres—Categorías de riesgo y especificaciones para su inclusión, exclusión o cambio—Lista de especies en riesgo. Mexico City: Diario Oficial.
- **Sousa M, Ricker M, Hernández HM. 2001.** Tree species of the family Leguminosae in Mexico. *Harvard Papers in Botany* **6**:339–365.
- **Sousa SM, Zárate PS. 1983.** *Flora mesoamericana. Glosario para Spermatophyta Español-Inglés.* Mexico City: Instituto de Biología UNAM.
- **Standley PC. 1920-1926.** Trees and shrubs of Mexico. *Contributions from the United States National Herbarium* **23**:1–1721.
- The Plant List. 2013. Version 1.1. *Available at http://www.theplantlist.org* (accessed on 10 June 2017).
- Torres Miranda A, Luna-Vega I, Oyama K. 2013. New approaches to the biogeography and areas of endemism of red oaks (*Quercus* L. Section *Lobatae*). *Systematic Biology* 62(4):555–573 DOI 10.1093/sysbio/syt021.
- Ulloa Ulloa C, Acevedo-Rodríguez P, Beck S, Belgrano MJ, Bernal R, Berry PE, Brako L, Celis M, Davidse G, Forzza RC, Robbert Gradstein S, Hokche O, León B, León-Yánez S, Magill RE, Neill DA, Nee M, Raven PH, Stimmel H, Strong MT, Villaseñor JL, Zarucchi JL, Zuloaga FO, Jørgensen PM. 2017. An integrated assessment of the vascular plant species of the Americas. *Science* 358(6370):1614–1617 DOI 10.1126/science.aa00398.
- **UNEP-WCMC. 2019.** The Checklist of CITES Species Website. *Available at http:// checklist.cites.org* (accessed on 15 August 2019).
- Valencia Avalos S. 2004. Diversidad del genero Quercus (Fagaceae) en Mexico. Boletín de la Sociedad Botánica de México 75:33–53 DOI 10.17129/botsci.1692.
- Vallejo MM, Ramírez MI, Casas A, Reyes A, López-Sánchez JG. 2018. Cambios en la distribución de sistemas agroforestales en el paisaje del Valle de Tehuacán-Cuicatlán, México. *Ecosistemas* 27(3):96–105 DOI 10.7818/ECOS.1501.
- Vázquez-García JA, Muñiz-Castro MÁ, Martínez-González RE, Nieves-Hernández
 G, Pulido-Ávila MG, Hernández-Vera G, Delgadillo OZ. 2019. Populus primaveralepensis sp. nov.(Salicaceae, Malpighiales), a new species of white poplar from the Bosque La Primavera Biosphere Reserve in western Mexico. *European Journal of Taxonomy* 14(498)1–16 DOI 10.5852/ejt.2019.498.

- Vázquez-Yanes C, Batis AI. 1996. Adopción de árboles nativos valiosos para la restauración ecológica y la reforestación. *Boletín de la Sociedad Botánica de México* 58:75–84 DOI 10.17129/botsci.1488.
- Villanueva-Díaz J, Cerano PJ, Stahle DW, Therell MD, Vázquez Selem L, Morán Martínez R, Luckman BH, Morán M. 2006. Árboles viejos del centro-norte de México. Folleto Científico 20. Durango: Instituto Nacional de Investigaciones Forestales, Agrícolas y Pecuarias, Gómez-Palacio.Villaseñor JL. 2016. Checklist of the native vascular plants of Mexico. *Revista Mexicana de Biodiversidad* 87(3):559–902 DOI 10.1016/j.rmb.2016.06.017.
- **Villaseñor JL, Ibarra-Marníquez G. 1998.** La riqueza arbórea de México. *Boletín del Instituto de Botánica de la Universidad de Guadalajara* **5**(1–3):95–105.
- Villaseñor JL, Ortiz E. 2014. Biodiversity of flowering plants (Division Magnoliophyta) in Mexico. *Revista Mexicana de Biodiversidad Supl* 85:S134–S142 DOI 10.7550/rmb.31987.
- Wickham H. 2011. The split-apply-combine strategy for data analysis. *Journal of Statistical Software* **40**(1):1–29.
- Willis KJ (ed.) 2017. *State of the World's Plants 2017. Report.* London: Royal Botanic Gardens, Kew.
- Wyse SV, Dickie JB. 2018. Taxonomic affinity, habitat and seed mass strongly predict seed desiccation response: a boosted regression trees analysis based on 17539 species. *Annals of Botany* 121(1):71–83 DOI 10.1093/aob/mcx128.