Peer

Secondary Succession under invasive species (*Pteridium aquilinum*) conditions in a seasonal dry tropical forest in southeastern Mexico

Alberto Jean Baptiste¹, Pedro A. Macario¹, Gerald A. Islebe², Benedicto Vargas-Larreta³, Luciano Pool⁴, Mirna Valdez-Hernández² and Jorge O. López-Martínez^{1,5}

¹ Departamento de Agricultura, Sociedad y Ambiente, El Colegio de la Frontera Sur, Chetumal, Quintana Roo, Mexico

² Departamento de Conservación de la Biodiversidad, Herbarium, El Colegio de la Frontera Sur, Chetumal, Quintana Roo, Mexico

³ División de Estudios de Postgrado e Investigación, Instituto Tecnológico de El Salto, El Salto, Durango, Mexico

⁴ Departamento de Agricultura, Sociedad y Ambiente, El Colegio de la Frontera Sur, Campeche, Campeche, Mexico

⁵ Cátedras, CONACYT, Ciudad de México, Mexico

ABSTRACT

The role of invasive species in ecosystem functioning represents one of the main challenges in ecology. *Pteridium aquilinum* is a successful cosmopolitan invasive species with negative effects on the ecological mechanisms that allow secondary succession. In this study, we evaluated the influence of *P. aquilinum* on secondary succession under different disturbances in a seasonal dry forest of the Yucatán Peninsula. We determined species richness, composition and the relative importance value in four sampling units. Fabaceae followed by Asteraceae, Meliaceae, Rubiaceae, Sapindaceae and Verbenaceae were the most species rich families. A dissimilarity analysis determined significant differences in beta diversity between sampling units. With a generalized linear model we found that species richness was best explained by site conditions, followed by calcium and soil organic matter. Also, the generalized linear model showed that abundance resulted in a strong correlation with site conditions and soil characteristics. Specific soil conditions related to phosphoro and calcium were also detected as beneficiary to the successional processes. Our results suggest that applying fire restriction and periodic cutting of the bracken fern, this can increase a higher diversity of species.

Subjects Biodiversity, Conservation Biology, Ecology, Plant Science Keywords Yucatán Peninsula, Secondary succession, Bracken fern, Fire, Invasive species

INTRODUCTION

Pteridium aquilinum (L.) Kuhn is considered one of the most successful global invasive species. Its distribution is related to processes of land use change derived from human activities, e.g., agricultural and livestock activities (*Rymer, 1976*). This species is particularly successful when light is not a limiting resource (*MacDougall & Turkington, 2005; Schneider, 2006*). *P. aquilinum* allelopathic characteristics and their tolerance to a wide range of

Submitted 2 March 2019 Accepted 15 April 2019 Published 28 May 2019

Corresponding author Jorge O. López-Martínez, jorgelopez@ecosur.mx, lmjorgeomar@gmail.com

Academic editor Tatiana Tatarinova

Additional Information and Declarations can be found on page 10

DOI 10.7717/peerj.6974

Copyright 2019 Jean Baptiste et al.

Distributed under Creative Commons CC-BY 4.0

OPEN ACCESS

How to cite this article Jean Baptiste A, Macario PA, Islebe GA, Vargas-Larreta B, Pool L, Valdez-Hernández M, López-Martínez JO. 2019. Secondary Succession under invasive species (*Pteridium aquilinum*) conditions in a seasonal dry tropical forest in southeastern Mexico. *PeerJ* 7:e6974 http://doi.org/10.7717/peerj.6974

environmental and soil conditions have helped to colonize almost all terrestrial ecosystems, except for deserts (Gliessman, 1976; Taylor, 1989). They have an underground rhizome which branches into long and short buds, can grow up to 2 m in a single season, which gives it a great capacity for colonization (Fletcher & Kirkwood, 1979). Additionally, through the creation of a physical barrier generated by the density of its canopy, it hinders the establishment of native species (Olson & Wallander, 2002). Similarly, it has been observed that the accumulation of biomass from the dry fronds modifies the frequency and intensity of fires, due to the increase of available fuel (Frankland, 1976; Crane, 1990). This exhausts the seed bank and limits the growth of seedlings (Da Silva Matos SR da de, 2006). The lack of competitors for limiting resources (Vandermeer, 1972), the absence of pests and herbivory, and their resistance to fire due to their ability to regrow from their rhizomes, give them strategic advantages over native species (Tolhurst & Turvey, 1992). Studies from Brazil, Ecuador, the Dominican Republic and Rwanda found that former active agricultural regions are currently held back due to the interruption of secondary succession processes (Hartig & Beck, 2003; Gallegos et al., 2015). In Mexico, most of the studies have been carried out in the south, mainly in the states of Quintana Roo, Campeche and Oaxaca (Schneider, 2006; Suazo-Ortuño et al., 2014). Likewise, it has been observed that the lack of strategies for their control can generate a substantial growth in a relatively short time, e.g., Schneider & Fernando (2010) found in the Calakmul reserve, that their coverage increased from 40 km² to 80 km² between 1982 and 2010. It was also observed that landscapes with invaded areas are less productive, have a reduced biological diversity and show severe impacts in the socio-economic dynamics of the affected regions, because the areas cannot be used by the owners (Schneider, 2004; Schneider, 2006; Suazo-Ortuño et al., 2014). Currently, insufficient studies have been developed in seasonally dry tropical forests that provide information on the historical effect and management of areas invaded by P. aquilinum, and its impact on the richness and floristic composition, and their influence on succession. Strategies are needed to restore areas affected by one of the most important invasive species in the world. It is important to mention that the establishment of invasive species affects the possibility of maintaining the net primary production of the ecosystems (*Ewel & Putz*, 2004; Gibbons et al., 2017; Feng, Fouqueray & Van Kleunen, 2019). Consequently, the aim of this work was to determine the effect of the invasion of *P. aquilinum* on secondary succession in a seasonally dry tropical forest.

MATERIALS & METHODS

Study site

The study was carried out in the *ejido* (communally managed land) Laguna Om (-89.15W 18.70N, -88.87W 18.40N WGS 84) in the south of the state of Quintana Roo, Mexico with an area of 84,998 ha (Fig. 1). The *ejido* is located in the geological formation called *Petén*, which belongs to the Paleocene-Eocene and is characterized by massive, compact macro and microcrystalline limestones, which have yellow to white coloring, with brown parts stained by iron oxides (*Wright, 1967; INEGI, 1993*). The terrain is flat with an undulated microrelief, and with wide depressions that present small plains. Its altitude above sea level varies between 100 and 150 m (*García, 1997; INEGI, 1993; IUSS Working Group WRB*,

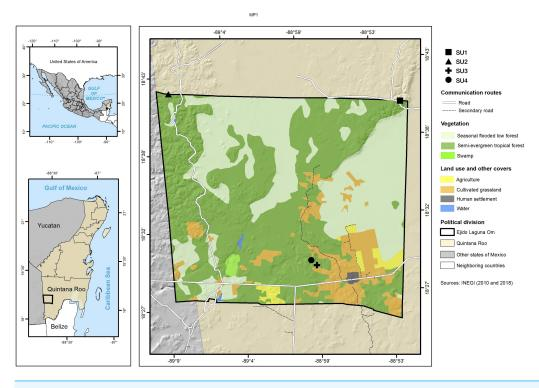


Figure 1 Study site. Location of the four sampled sites and information on vegetation types and cover use.

Full-size DOI: 10.7717/peerj.6974/fig-1

2015). The climate is Aw (x') i, warm subhumid, with precipitation in summer and some in the winter (*García*, 1997). The climatological station located in the center-south part of the *ejido* reports 1,290 mm/year of precipitation and an average annual temperature of 26 °C. Soils are Leptosols, Vertisols and Gleysols (*INEGI*, 1993). The dominant vegetation in the study area is seasonal dry tropical forest, and the terrain is low seasonal flooded forest and savanna (*Miranda & Hernández*, 1963).

Sampling design

Sampling units were selected based on several conditions. Each of the four sampling units has eight plots (SU) of 10×10 m (100 m^2), which were randomly selected. This gives a total of 32 plots. To evaluate the importance of the soil properties on the richness and abundance of species, soil samples were taken in all the sampling units. 12 soil samples per plot were mixed, giving one composite sample of 2 kg for each sampling unit. Soil analyses were based on the Official Mexican Standard (NOM) 021 RECNAT-2000. The soil samples were dried at room temperature (22-25 °C), macerated and sieved with a 10 mm mesh screen and the following characteristics were analyzed: Total nitrogen (Nt, Micro Kjeldahl method), Phosphorus (Olsen method), Potassium (K, AS-12 with ammonium acetate), pH (Walkley and Black method), texture (Bouyoucos, method), Ca, Na, and soil organic matter (SOM).

Plots characteristics

Three sampling units were established in areas invaded by P. aquilinum for approximately 50 years (from 1960 till present). The age and the frequency of fires of the sample units were defined according to the information provided by local farmers. Sampling unit 1 (SU1) consisted of areas with regular periods of burning every two or three years during the last fifty years. The last recorded fire occurred in 2015; vegetation sampling was carried out one year after the last fire (2016). Sampling unit 2 (SU2) was established in areas invaded by ferns during the last 50 years, but the last burning occurred 12 years ago (2007). In SU1 and SU2, fires were natural and the presence of abundant biomass of P. aquilinum and together with higher temperatures during the dry season increased fire probability. Contrary, sampling unit 3 (SU3) was established in areas with a similar land use history, but since 2010 fire was controlled and the removal method applied by Macario (2010) was applied. This method consists of weekly cuttings (locally known as *chapeos*) during two months, followed by monthly cuttings throughout the year. Later quarterly and semi-annual cuttings are applied depending on the density of the fern. A fourth sampling unit (SU4) was established in areas that were burned for the last time in 2007 for the establishment of the milpa system (slash-and-burn agriculture), and was left for recovery since 2009. This area never presented invasion by ferns. All the sampling units presented similar conditions in relation to climate, stoniness, slope and altitude.

Sampling

The sampling was carried out between May and June 2016. In each of the plots the following variables were recorded: diameter at breast height (DBH) of all tree species >0.5 cm and the taxonomic identity of each species (*Wyatt-Smith & Foenander*, 1962). All registered individuals were identified from dichotomous botanical keys (*Standley & Steyermark*, 1958) and existing floristic listings (*Sousa & Cabrera*, 1983; *Pennington & Sarukhán*, 2005). The community of plant species was characterized in each of the four SUs establishing richness and abundance. The Importance Value Index (IVI) was determined in each of the treatments.

IVI = relative density + relative basal area + relative frequency

Where: relative density = (number of individuals of species/total number of individuals)*100; relative basal area = (basal area of a species/basal area of all species)*100; relative frequency = (frequency of a species/ frequency of all species)*100 (*Kent*, 2011).

Data analysis

To compare the taxonomic diversity of the treatments, a rarefaction analysis (interpolation) and extrapolation (prediction) of the Hill numbers were performed, based on sample size and coverage, which represents a unified criterion to contrast the diversity of multiple assemblages (*Hsieh, Ma & Chao, 2016*). The analysis was carried out based on the order q (richness of species), and richness estimators were determined with the iNEXT software package R (*Chambers, 2008; Hsieh, Ma & Chao, 2016*). The variation in the composition of species was analyzed through a non-metric multidimensional scaling (NMDS). To reduce the effect of very abundant species, and to level the effect of rare species, the fourth

 Table 1
 Sampling units characteristics with richness of taxa, abundances of shrubs, trees and Pteridium. All abundances were calculated with areas of 100 m². Fire frequency is expressed as decadal events for the last 50 years.

SU	Family	Genus	Species		Trees abundances	Total abundances	Fronds of P. aquilinum	Decadal fire frequency
SU1	9	10	11	0	193	193	3,500-4,000	15
SU2	13	18	20	13	57	70	800-1,100	10
SU3	20	31	34	56	752	808	0	10
SU4	32	49	54	209	882	1,091	0	12
Total	33	56	63	278	1,884	2,162		

root transformation in the PRIMER-E 6.1.12 software was applied. Statistically significant differences in the composition of tree species between the different plots were calculated with a dissimilarity analysis (ANOSIM) in PRIMER-E 6.1.12 (*Clarke & Gorley, 2006*). Finally, a generalized linear model (GLM) was carried out between the species richness and abundance and the soil variables with the package glm2 (*Marschner, 2011*) in the R software (*R Development Core Team, 2012*). Prior to the analysis, multicollinearity of variables was established to avoid redundancy (*Zuur, Hilbe & Ieno, 2013*).

RESULTS

Composition and floristic richness

There were 2,162 individuals belonging to 33 families, 56 genera and 63 species, recorded in the 32 sampled plots (SU1 to SU4). Of the total recorded individuals, 1884 (87%) were trees and 278 (13%) shrubs. The sampling unit with the highest diversity was SU4 with 32 families, 49 genera, 54 species and 1091 individuals, of which 882 were trees and 209 shrubs. On the other hand, SU1 showed the lowest species richness with 11 species, belonging to nine families, and a total of 193 trees without the presence of shrubs (Table 1). The families with a higher richness of recorded species were Fabaceae with 11 species, followed by Asteraceae, Meliaceae, Rubiaceae, Sapindaceae and Verbenaceae with three species each, contributing 41% of the total of the species registered in the plots. The genera that presented the highest number of species were Lonchocarpus with five, and Thevetia, Eugenia and Coccoloba with two species respectively. The largest number of individuals was distributed among the following families: Rubiaceae with 572, Araliaceae (237), Fabaceae (233), Polygonaceae (159), Cecropiaceae (134), Asteraceae (115), Ulmaceae (110) and Sapindaceae with 104. Species with higher densities were Guettarda combsii Urb. (522), Dendropanax arboreus (L.) Decne. & Planch. (237), Coccoloba spicata Lundell (158), Cecropia peltata L. (134) and Trema micrantha (L.) Blume (108), and together formed 54% of the inventoried species.

NMDS (Fig. 2) showed clear differences between sampling units. The stress obtained in the test (0.18%) is probably influenced by the variability in the composition of species of SU4. The dissimilarity of species is a good measure to identify the distribution of the ecological niche between the species. The dissimilarity analysis (ANOSIM) determined significant differences in the dissimilarity between the different plots, indicating that beta diversity varied between sampling units. In this case, the variation percentage ranged from

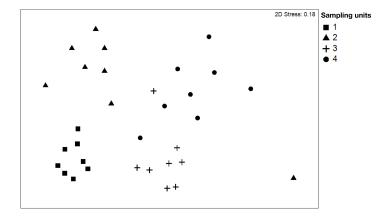


Figure 2 Non-metric multidimensional scaling (NMDS) plot of tree species of the four sampling units. Full-size DOI: 10.7717/peerj.6974/fig-2

 Table 2
 Results of ANOSIM comparisons of community composition among SU, showing test statistics for global and pair-wise comparisons.

	r	р
All SU	0.0714	0.01
SU1, SU2	0.68	0.02
SU1, SU3	0.917	0.02
SU1, SU4	0.845	0.02
SU2, SU3	0.635	0.05
SU2, SU4	0.607	0.02
SU3, SU4	0.652	0.03

60% to 91% between the plots. Our results showed that the plots SU1 and SU3 are the plots with a higher degree of differentiation in the composition of species, and SU1 and SU2 are those with a lower percentage of differentiation (Table 2).

Statistically significant differences were observed for species richness among the evaluated sampling units. It was observed that species richness decreased from SU4 to SU1. Likewise, abundance showed the same pattern, except for SU2 which presented the lowest abundance. It was also observed that the sampling effort performed is representative for the richness and composition of the biota of the region (between 98 and 99% for SU1, SU3 and SU4 and 88% for SU2; Table 3).

Relative Importance value index (IVI)

The IVI was obtained in each of the four SU and IVI data for each of the species are presented (Fig. 3). In SU1, the species with the highest IVI are *Coccoloba spicata, Lonchocarpus rugosus* Benth., *Croton* sp1, *Hippocratea excelsa* Kunth. and *Diospyros verae-crucis* Standley. Regarding SU2, the species that characterize this community considering the highest IVI were: *Lysiloma latisiliquum* (L.) Benth., *Bursera simaruba* (L) Sarg., *Malvaviscus arboreus* Cav., *Trema micrantha, Metopium brownei* (Jacq.) Urb., *Simarouba glauca* DC and *Guettarda combsii*. The characteristic species of SU3 based on IVI were *Guettarda combsii*, *Hampea trilobata* Stand., *Zuelania guidonia* (Sw.) Britton & Millsp., *Coccoloba*

Table 3 Observed and estimated species richness for all woody plants >0.5 cm dbh. Different letters indicate significant differences. Raref., rarefaction (for 70 individuals); S.obs. observed; dD., estimated (with 70 individuals), qD.LCL, qD.UCL the bootstrap lower and upper confidence limits for the diversity of order q at the specified level in the setting (with a default value of 0.95); SC.LCL, SC.UCL = the bootstrap lower and upper confidence limits for the expected sample coverage at the specified level in the setting (with a default value of 0.95).

SM	М	Ν	S.obs	qD.LCL, qD.UCL	qD	SC.LCL, SC.UCL	SC
SU1	8	193	11a	9.40-12.62	9.4a	8.40-10.32	0.99
SU2	8	70	20b	16.4–25.86	18.78bc	15.53-22.03	0.88
SU3	8	808	34c	29.63-38.37	15.21c	14.28–16.19	0.99
SU4	8	1,091	54d	47.47-60.53	22.41db	21.45-23.38	0.98
Total	32	2,162	63				

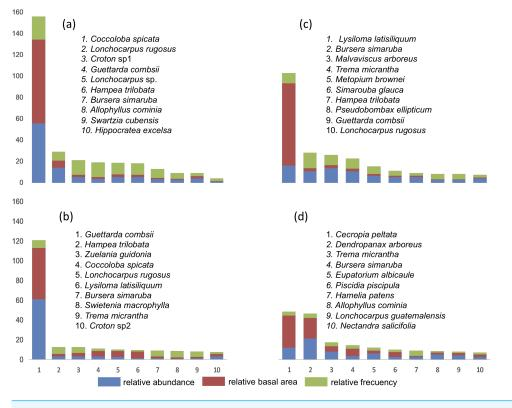


Figure 3 List of tree species with 90% of the Relative Importance Value Index (IVI) in each plot. (A) SU1, (B) SU2, (C) SU3, (D) SU4.

spicata, Lonchocarpus rugosus Benth., Lysiloma latisiliquum, Bursera simaruba, Swietenia macrophylla King, Trema micrantha and Croton sp2. Finally, the species with greater relative importance in SU4 were Cecropia peltata, Dendropanax arboreus, Trema micrantha, Bursera simaruba, Eupatorium albicaule Sch. Bip. ex Klatt, Piscidia piscipula (L.) Sarg., Hamelia patens Jacq., Allophylus cominia (L.) Sw., Lonchocarpus guatemalensis Benth., Nectandra salicifolia Kunth., Coccoloba spicata Lundell, Aegiphila monstrosa Moldenke, Bourreria oxyphylla Stand., Verbesina gigantea Jacq. and Guettarda combsii.

Full-size DOI: 10.7717/peerj.6974/fig-3

Table 4Soil nutrients of SU1, SU2, SU3 and SU4: Nitrogen (N %), Phosphorus (P mg*kg), Potassium (mg*kg), Sodium (Na mg*kg), Calcium (Ca %), soil organic matter (SOM %), C org and pH. ± standard error.

SU	Ν	SOM	Р	К	Na	Ca	Corg	рН
SU1	$0.32\pm(0.04)$	$4.66\pm(0.6)$	$0.07\pm(0.02)$	$2.92\pm(0.5)$	$0.18 \pm (0.02)$	$2.93 \pm (0.6)$	$5.68 \pm (0.27)$	$7.57 \pm (0.06)$
SU2	$0.25\pm(0.04)$	$3.2\pm(0.5)$	$0.05\pm(0.01)$	$1.95\pm(0.69)$	$0.13 \pm (0.01)$	$3.82\pm(0.49)$	$5.23 \pm (0.28$	$7.73 \pm (0.03)$
SU3	$0.19 \pm (0.05)$	$2.61\pm(0.61)$	$0.03\pm(0.01)$	$2.9\pm(0.53)$	$0.12\pm(0.03)$	$3.4\pm(0.9)$	$5.85 \pm (0.55)$	$7.71\pm(0.09)$
SU4	$0.24\pm(0.09)$	$3.27 \pm (1.19)$	$0.05\pm(0.02)$	$3.51 \pm (1.22)$	$0.1\pm(0.03)$	$1.7\pm(0.18)$	$4.94 \pm (0.49)$	$7.60 \pm (0.03)$

Table 5Variation partitioning of woody species richness and abundance through General LinealModel (GLM) and influence of each variable in the model.

Variable	% Total explain model		Estimate	Sta. Error	z value	P
Richness	72.1	(Intercept)	1.77947	1.95533	0.91	0.362789
		SU	0.73231	0.02402	30.49	0.0001
		Р	-0.49618	1.00638	-0.493	0.621985
		Κ	0.01219	0.02337	0.521	0.602098
		Na	-0.90082	0.71579	-1.258	0.208212
		Ca	0.12279	0.026	4.723	2.32E-06
		Corg	-0.07272	0.02142	-3.395	0.000686
		рН	0.05628	0.24927	0.226	0.821389
		(Intercept)	6.54206	5.07398	1.289	0.19728
	60.2	SU	0.47363	0.05821	8.136	4.08E-16
		Р	6.74966	2.76212	2.444	0.01454
Abundance		Κ	0.05896	0.05884	1.002	0.31634
		Na	-4.72098	2.04024	-2.314	0.02067
		Ca	0.18468	0.0689	2.681	0.00735
		Corg	-0.14126	0.05598	-2.524	0.01162
		рН	-0.69346	0.65187	-1.064	0.28742

Diversity and abundance

The species richness and conditions of the sampling units considering the disturbance frequency resulted in significant differences. SU3 showed almost twice the number of species found in SU1 and SU2. As expected, SU4 was the site with the highest species richness (Table 3). Table 4 summarizes soil characteristics. Soil organic matter and N were excluded from the analysis, as those values indicated collinearity >10. GLM showed a strong correlation between the species richness of tree species. Variables, which explained best species richness, were site conditions, followed by Ca and soil organic matter. Also, GLM showed that abundance resulted in a strong correlation with site conditions and soil characteristics. Species abundance was best explained by site conditions, P, Ca and organic C (Table 5).

DISCUSSION

The floristic composition in the all evaluated sampling units (SU1 to SU4) was represented mainly by species of the Fabaceae. This agrees with results of secondary vegetation studies

carried out in the Yucatán Peninsula (*Mizrahi, Ramos-Prado & Jiménez-Osornio, 1997*; *Pool-Estrella, 1998*; *Góngora-Chín, 1999*; *González-Iturbe, Olmsted & Tun-Dzul, 2002*; *Ceccon, Sánchez & Campo, 2004*; *Islebe et al., 2015*). Other authors like *Sánchez-Sánchez* & *Islebe (2002)* and *Duno et al. (2012)* found that Fabaceae are particularly diverse in the southern region of the Yucatán Peninsula due to the precipitation gradient and its biogeographical affinity to the biota of Central America. Furthermore, it has been widely reported that it is the dominant family in secondary vegetation at different successional stages (Sánchez & Islebe, 1999; Flores & Bautista, 2012; López-Martínez et al., 2013; Valdez-Hernández et al., 2015).

The species with the highest densities recorded in the sampling units is a group of species with resprouting capacities: *C. spicata, L. rugosus, Croton* sp1, *H. trilobata, B. simaruba, G. combsii, Croton* sp2, (SU1 and SU2) characteristic of degraded areas. Sites SU3 (fern with cutting removal) and SU4 (bracken free) presented the highest IVI values of species with seed reproduction (*L. latisiliquum, M. brownei, P. ellipticum, C. peltata, N. salicifolia*). Other studies in the Yucatán Peninsula found similar distribution patterns of those tree species in secondary vegetation of seasonal dry forests (*Dupuy et al., 2012; Valdez-Hernández et al., 2014; Valdez-Hernández et al., 2019*). Differential successional routes can be observed depending on the origin of the disturbance (*Ferguson et al., 2003*), which explains the dissimilarity in species composition between SU1-3 and SU4. The low values of the IVI in most of the recorded species indicate specific traits like fast growth and differential adaptation to soil and site characteristics. Similar conditions were observed in a seasonal dry tropical forest of northern Quintana Roo where, in hurricane-damaged areas, few species dominated (*Sánchez & Islebe, 1999*).

The variation of species richness and abundance recorded by the rarefaction results is attributed to the invasion of *P. aquilinum* and the history of land use in the area. This reflects dominance patterns of species, and therefore beta diversity (*López-Martínez et al., 2013*). The results suggest that while controlling the frequency of fires does not eradicate the invasive species, it can increase the diversity of species, e.g., SU2 showed higher richness than SU1. Also, the low species richness can be explained by the different edaphic conditions present in each sampling unit (depth, stoniness among others). Fires, occasional or frequent, favor the spread of bracken fern. The establishment of species in SU1 and SU2 is limited by shallow soils with little organic matter and characterized by species of secondary forest patches (*Suazo-Ortuño et al., 2014*; *Valdez-Hernández et al., 2014*).

Three of the sampling units with *Pteridium* indicate that the recent history of land use contributes to an understanding of the variation of species richness. It has been observed that fires caused in areas dominated by *P. aquilinum* tend to be more intense than those that occur in other types of cover (*Cawson et al., 2018*). The high frequency of fires has a negative consequence, and greater impact on tree species than on invasive species such as *Pteridium* (*Roos et al., 2010*). The highest dissimilarity was found between SU1 and SU3, as a consequence of the cutting technique of *P. aquilinum*. This favored environmental heterogeneity and the establishment of short-lived species, as well as species of late successional ages.

Heterogenous environmental conditions of the area explain why the age of the vegetation could influence the results and restricts the regeneration in SU1. Probably, the absence of seed banks and the frequency of burning will eventually interrupt the succession. There was a high floristic dissimilarity among all sampling units (Table 3). The high dissimilarities suggest that most species of the sampling units have a high turnover rate. *López-Martínez et al. (2013)* reported that significant differences in the dissimilarity between successional age classes indicate that the composition of the species changes during the succession. From other studies analyzing succession in seasonal dry tropical forests in the Yucatán Peninsula, we observe a similar trend (*Valdez-Hernández et al., 2014*).

Our results show that there is a strong relationship between species richness and abundance with the conditions of the site and some chemical soil variables. In particular, our results showed a direct relationship between species richness and abundance with P and Ca. The positive relationship with P and Ca suggests that concentrations of both elements are available given the dynamics of the organic matter in SU3 and SU4, which has not been interrupted by fire disturbances. Similar soil conditions are reported by *Bautista et al. (2005)*. The relationship between Na and C_{org} suggest that metabolic activity of soil microorganisms (*Ceccon, Huante & Campo, 2003; Eaton & Lawrence, 2006; Lange et al., 2015; Rodrigues et al., 2016*) are favoring the regeneration of SU3 and SU4. On the other hand, studies carried out in degraded sites found that the concentrations of C_{org} and Na can be reduced for several years before the restoration of soil dynamics begins (*Schlesinger & Bernhardt, 2013*), which explains low species diversity and abundance in SU1 and SU2.

CONCLUSIONS

Sampling sites with higher fire frequency had lower diversity values and observed species numbers. In sites without fires and bracken removal, no increase in species recruitment was observed. We observed that the control of fern cover with constant cuttings favors richness and species composition, and steps up secondary succession. Specific soil conditions related to P and Ca were also detected as beneficiary to the successional processes.

ACKNOWLEDGEMENTS

We appreciate comments by three anonymous reviewers and the collaboration of Luis Candelario Sánchez in field data collection and Beatrice Wallace Pearson for her invaluable support for the English edition.

ADDITIONAL INFORMATION AND DECLARATIONS

Funding

This work was supported by the National Forest Commission of Mexico (201623P0050 number proyect). The funders had no role in study design, data collection and analysis, decision to publish, or preparation of the manuscript.

Grant Disclosures

The following grant information was disclosed by the authors: National Forest Commission of Mexico: 201623P0050.

Competing Interests

The authors declare there are no competing interests.

Author Contributions

- Alberto Jean Baptiste conceived and designed the experiments, performed the experiments, analyzed the data, prepared figures and/or tables, authored or reviewed drafts of the paper, approved the final draft.
- Pedro A. Macario conceived and designed the experiments, performed the experiments, authored or reviewed drafts of the paper, approved the final draft.
- Gerald A. Islebe analyzed the data, contributed reagents/materials/analysis tools, authored or reviewed drafts of the paper, approved the final draft.
- Benedicto Vargas-Larreta contributed reagents/materials/analysis tools, authored or reviewed drafts of the paper, approved the final draft.
- Luciano Pool contributed reagents/materials/analysis tools, approved the final draft.
- Mirna Valdez-Hernández analyzed the data, contributed reagents/materials/analysis tools, prepared figures and/or tables, authored or reviewed drafts of the paper, approved the final draft.
- Jorge O. López-Martínez conceived and designed the experiments, analyzed the data, prepared figures and/or tables, authored or reviewed drafts of the paper, approved the final draft.

Data Availability

The following information was supplied regarding data availability:

López-Martínez, J.O. (2019). Raw data of diversity, abundance and soil samples (Version Final version) [Data set]. PeerJ. Zenodo. http://doi.org/10.5281/zenodo.2649736.

Supplemental Information

Supplemental information for this article can be found online at http://dx.doi.org/10.7717/ peerj.6974#supplemental-information.

REFERENCES

- Bautista F, Palacio G, Ortiz M, Batllori E, Castillo M. 2005. El origen y el manejo maya de las geoformas, suelos y aguas en la Península de Yucatán. In: Bautista-Zúñiga F, Palacio, eds. *Caracterización y manejo de los suelos de la Península de Yucatán: implicaciones agropecuarias, forestales y ambientales*. Mérida: Univ. Aut. de Campeche, Univ. Aut. de Yucatán, Inst. Nal. de Ecología México, 21–32.
- **Cawson JG, Duff TJ, Swan MH, Penman TD. 2018.** Wildfire in wet sclerophyll forests: the interplay between disturbances and fuel dynamics. *Ecosphere* **9**(**5**):e02211 DOI 10.1002/ecs2.2211.

- Ceccon E, Huante P, Campo J. 2003. Effects of nitrogen and phosphorus fertilization on the survival and recruitment of seedlings of dominant tree species in two abandoned tropical dry forests in Yucatán, Mexico. *Forest Ecology and Management* 182(1–3):387–402 DOI 10.1016/S0378-1127(03)00085-9.
- Ceccon E, Sánchez S, Campo J. 2004. Tree seedling dynamics in two abandoned tropical dry forests of differing successional status in Yucatán, Mexico: a field experiment with N and P fertilization. *Plant Ecology* 170(2):277–285 DOI 10.1023/B:VEGE.0000021699.63151.47.
- Chambers J. 2008. Software for data analysis: programming with R. New York: Springer.
- **Clarke KR, Gorley RN. 2006.** Primer V6: user manual—tutorial. PRIMER-E. Plymouth Marine Laboratory, UK.
- Crane MF. 1990. Pteridium aquilinum. Available at http://www.fs.fed.us/database/feis/ plants/fern/pteaqu/all.html (accessed on 4 October 2018).
- **Da Silva Matos SR da de S. 2006.** The invasion of *Pteridium aquilinum* and the impoverishment of the seed bank in fire prone areas of Brazilian Atlantic Forest. *Biodiversity* & *Conservation* **15(9)**:3035–3043 DOI 10.1007/s10531-005-4877-z.
- Duno R, Can-Itza LL, Rivera-Ruiz A, Calvo-Irabién LM. 2012. Regionalización y relaciones biogeográficas de la Península de Yucatán con base en los patrones de distribución de la familia Leguminosae. *Revista Mexicana de Biodiversidad* 83(4):1053–1072.
- Dupuy JM, Hernández-Stefanoni JL, Hernández-Juárez RA, Tetetla-Rangel E, López-Martínez JO, Leyequién-Abarca E, Tun-Dzul FJ, May-Pat F. 2012. Patterns and correlates of tropical dry forest structure and composition in a highly replicated chronosequence in Yucatán, Mexico. *Biotropica* 44(2):151–162 DOI 10.1111/j.1744-7429.2011.00783.x.
- Eaton JM, Lawrence D. 2006. Woody debris stocks and fluxes during succession in a dry tropical forest. *Forest Ecology and Management* 232(1–3):46–55 DOI 10.1016/j.foreco.2006.05.038.
- Ewel JJ, Putz FE. 2004. A place for alien species in ecosystem restoration. Frontiers in Ecology and the Environment 2(7):354–360 DOI 10.1890/1540-9295(2004)002[0354:APFASI]2.0.CO;2.
- Feng Y, Fouqueray TD, Van Kleunen M. 2019. Linking Darwin's naturalization hypothesis and Elton's diversity-invasibility hypothesis in experimental grassland communities. *Journal of Ecology* 107(2):794–805 DOI 10.1111/1365-2745.13061.
- Ferguson BG, Vandermeer J, Morales H, Griffith DM. 2003. Post-agricultural succession in El Peten, Guatemala. *Conservation Biology* 17(3):818–828 DOI 10.1046/j.1523-1739.2003.01265.x.
- **Fletcher W, Kirkwood R. 1979.** The bracken (Pteridium aquilinum (L.) Kuhn); its biology and control. In: Dyer AF, ed. *The experimental biology of ferns*. London: Academic Press.
- **Flores JS, Bautista F. 2012.** El conocimiento de los mayas yucatecos en el manejo del bosque tropical estacional: las plantas forrajeras. *Revista Mexicana de Biodiversidad* **83(2)**:503–518.

- **Frankland B. 1976.** Phytochrome control of seed germination in relation to the light environment. In: Smith H, ed. *Light and plant development*. London: Butterworth-Heinemann, 477–491 DOI 10.1016/B978-0-408-70719-0.50035-8.
- Gallegos SC, Hensen I, Saavedra F, Schleuning M. 2015. Bracken fern facilitates tree seedling recruitment in tropical fire-degraded habitats. *Forest Ecology and Management* 337:135–143 DOI 10.1016/j.foreco.2014.11.003.
- **García E. 1997.** Carta de climas Escala 1: 1,000,000 según el Sistema de Köppen Modificado por García. *Available at http://www.conabio.gob.mx/informacion/gis/* (accessed on October 2018).
- Gibbons SM, Lekberg Y, Mummey DL, Sangwan N, Ramsey PW, Gilbert JA. 2017. Invasive plants rapidly reshape soil properties in a grassland ecosystem. *mSystems* 2:e00178-16 DOI 10.1128/mSystems.00178-16.
- **Gliessman SR. 1976.** Allelopathy in a broad spectrum of environments as illustrated by bracken. *Botanical Journal of the Linnean Society* **73(1–3)**:95–104 DOI 10.1111/j.1095-8339.1976.tb02015.x.
- **Góngora-Chín RE. 1999.** Levantamiento florístico, determinación del índice de densidad y el coeficiente de similitud de especies de la zona costera de Seybaplaya, municipio de Champotón, a Hampolol, municipio de Campeche, México. Bachelor Thesis, Universidad Autónoma de Campeche.
- González-Iturbe JA, Olmsted I, Tun-Dzul F. 2002. Tropical dry forest recovery after long term Henequen (sisal, *Agave fourcroydes* Lem.) plantation in northern Yucatan, Mexico. *Forest Ecology and Management* 167(1–3):67–82
 DOI 10.1016/S0378-1127(01)00689-2.
- Hartig K, Beck E. 2003. The bracken fern (Pteridium arachnoideum (Kaulf.) Maxon) dilemma in the Andes of Southern Ecuador. *Ecotropica* 9:3–13.
- Hsieh TC, Ma KH, Chao A. 2016. iNEXT: an R package for rarefaction and extrapolation of species diversity (Hill numbers). *Methods in Ecology and Evolution* 7(12):1451–1456 DOI 10.1111/2041-210X.12613.
- **Islebe GA, Sánchez-Sánchez O, Valdéz-Hernández M, Weissenberger H. 2015.** Distribution of vegetation types. In: Islebe GA, Calmé S, León-Cortes JL, Schmook B, eds. *Biodiversity and conservation of the Yucatan Peninsula*. Cham: Springer, 39–53.
- **IUSS Working Group WRB. 2015.** World reference base for soil resources 2014, update 2015 International soil classification system for naming soils and creating legends for soil maps. World Soil Resources Reports No. 106. FAO, Rome.
- **Kent M. 2011.** *Vegetation description and data analysis: a practical approach.* Hoboken: John Wiley & Sons.
- Lange M, Eisenhauer N, Sierra CA, Bessler H, Engels C, Griffiths RI, Mellado-Vázquez PG, Malik AA, Roy J, Scheu S, Steinbeiss S, Thomson BC, Trumbore SE, Gleixner G. 2015. Plant diversity increases soil microbial activity and soil carbon storage. *Nature Communications* 6:Article 6707 DOI 10.1038/ncomms7707.
- **López-Martínez JO, Hernández-Stefanoni JL, Dupuy JM, Meave JA. 2013.** Partitioning the variation of woody plant β -diversity in a landscape of secondary

tropical dry forests across spatial scales. *Journal of Vegetation Science* **24**(1):33–45 DOI 10.1111/j.1654-1103.2012.01446.x.

- Macario PA. 2010. Método para la restauración de áreas invadidas por el helecho Pteridium aquilinum (L.)Kuhn, en el sur de Quintana Roo. Available at http:// www.biosakbe.com/desarrollo_rural_sustentable/docs/espanol/p9.pdf (accessed on 30 October 2018).
- MacDougall AS, Turkington R. 2005. Are invasive species the drivers or passengers of change in degraded ecosystems? *Ecology* 86(1):42–55 DOI 10.1890/04-0669.
- **Marschner IC. 2011.** glm2: Fitting generalized linear models. R package version 1. *Available at http://CRAN.R-project.org/package=glm2*.
- Miranda F, Hernández XE. 1963. Los tipos de vegetación de México y su clasificación. Boletin de la Sociedad Botánica de México 28:29–179 DOI 10.17129/botsci.1084.
- Mizrahi A, Ramos-Prado J, Jiménez-Osornio J. 1997. Composition, structure, and management potential of secondary dry tropical vegetation in two abandoned henequen plantations of Yucatan, Mexico. *Forest Ecology and Management* **96(3)**:273–282 DOI 10.1016/S0378-1127(97)00008-X.
- National Institute of Statistics and Geography (INEGI). 1993. Anuario estadístico. Quintana Roo 1993. Aguascalientes: INEGI.
- Olson BE, Wallander RT. 2002. Effects of invasive forb litter on seed germination, seedling growth and survival. *Basic and Applied Ecology* 3(4):309–317 DOI 10.1078/1439-1791-00127.
- **Pennington TD, Sarukhán J. 2005.** *Árboles tropicales de México. Manual para la identificación de las principales especies.* México: Universidad Nacional Autónoma de México, Fondo de Cultura Económica.
- **Pool-Estrella MR. 1998.** Estructura y fisonomía de la vegetación de la zona costera de Seybaplaya, municipio de Champotón, a Hampolol, municipio de Campeche. Bachelor Thesis, Universidad Autónoma de Campeche.
- **R Development Core Team. 2012.** R: a language and environment for statistical computing. Vienna: R Foundation for Statistical Computing. *Available at http://www.R-project.org/*.
- Rodrigues PMS, Schaefer CEGR, De Oliveira Silva J, Ferreira Júnior WG, Dos Santos RM, Neri AV. 2016. The influence of soil on vegetation structure and plant diversity in different tropical savannic and forest habitats. *Journal of Plant Ecology* 11(2):226–236.
- Roos K, Rollenbeck R, Peters T, Bendix J, Beck E. 2010. Growth of tropical bracken (*pteridium arachnoideum*): response to weather variations and burning. *Invasive Plant Science and Management* 3(4):402–411 DOI 10.1614/IPSM-D-09-00031.1.
- Rymer L. 1976. The history and ethnobotany of bracken. *Botanical journal of the Linnean Society* 73(1–3):151–176 DOI 10.1111/j.1095-8339.1976.tb02020.x.
- Sánchez O, Islebe G. 1999. Hurricane Gilbert and structure changes in a tropical forest in south-eastern Mexico. *Global Ecology and Biogeography* 8(1):29–38 DOI 10.1046/j.1365-2699.1999.00317.x.

- Sánchez-Sánchez O, Islebe GA. 2002. Tropical forest communities in southeastern Mexico. *Plant Ecology* 158(2):183–200 DOI 10.1023/A:1015509832734.
- Schlesinger WH, Bernhardt ES. 2013. *Biogeochemistry: an analysis of global change*. UK: Academic Press.
- Schneider LC. 2004. Bracken fern invasion in Southern Yucatán: a case for land-change science. *Geographical Review* 94(2):229–241 DOI 10.1111/j.1931-0846.2004.tb00169.x.
- Schneider LC. 2006. Invasive species and land-use: the effect of land management practices on bracken fern invasion in the region of Calakmul, Mexico. *Journal of Latin American Geography* 5(2):91–107.
- Schneider LC, Fernando DN. 2010. An untidy cover: invasion of Bracken Fern in the shifting cultivation systems of southern Yucatan, Mexico. *Biotropica* 42(1):41–48 DOI 10.1111/j.1744-7429.2009.00569.x.
- **Sousa M, Cabrera EF. 1983.** Listados florísticos de México. In: *II. Flora de Quintana Roo. Instituto de Biologia.* Mexico City: UNAM, México.
- **Standley PC, Steyermark JA. 1958.** *Flora of Guatemala*. Chicago: Chicago Museum of Natural History DOI 10.5962/bhl.title.2270.
- Suazo-Ortuño I, Lopez-Toledo L, Alvarado-Díaz J, Martinez-Ramos M. 2014. Landuse change dynamics, soil type and species forming mono-dominant patches: the case of *Pteridium aquilinum* in a neotropical rain forest region. *Biotropica* 47(1):1–9 DOI 10.1111/btp.12181.
- **Taylor JA. 1989.** Bracken toxicity and carcinogenicity as related to animal and human health: papers given at a meeting held at the UCNW, Bangor, Wales, UK on 28th 1988. Wales: International Bracken Group.
- Tolhurst KG, Turvey ND. 1992. Effects of bracken (*Pteridium esculentum* (forst f.) cockayne) on eucalypt regeneration in west-central Victoria. *Forest Ecology and Management* 54(1–4):45–67 DOI 10.1016/0378-1127(92)90004-S.
- Valdez-Hernández M, Gil-Medina R, López-Martínez JO, Torrescano-Valle N, Cabanillas-Terán N, Islebe GA. 2019. Succession and the relationship between vegetation and soil in the marl quarries of the Yucatán peninsula, Mexico. *Forests* 10(2):Article 116 DOI 10.3390/f10020116.
- Valdez-Hernández M, Gonzalez-Salvatierra C, Reyes C, Jackson P, Andrade JL. 2015. Physiological ecology of vascular plants. In: Islebe GA, Calmé S, León-Cortés JL, Schmook B, eds. *Biodiversity and conservation of the Yucatan Peninsula*. New York: Springer.
- Valdez-Hernández M, Sánchez O, Islebe GA, Snook LK, Negreros-Castillo P. 2014. Recovery and early succession after experimental disturbance in a seasonally dry tropical forest in Mexico. *Forest Ecology and Management* 334:331–343 DOI 10.1016/j.foreco.2014.09.018.
- Vandermeer JH. 1972. Niche Theory. *Annual Review of Ecology and Systematics* 3:107–132 DOI 10.1146/annurev.es.03.110172.000543.
- Wright AC. 1967. El reconocimiento de los suelos de la Península de Yucatán. Chapingo: Colegio de Postgraduados.

- **Wyatt-Smith J, Foenander EC. 1962.** Damage to regeneration as a result of logging. *Malayan Forester* **25**:40–44.
- **Zuur AF, Hilbe JM, Ieno EN. 2013.** *A beginner's guide to GLM and GLMM with R: a frequentist and bayesian perspective for ecologists.* Newburgh: Highland Statistics Limited.