# PeerJ





Submitted 26 January 2023 Accepted 23 February 2024 Published 25 March 2024

Corresponding author Yedda Christina Bezerra Barbosa de Oliveira, yedda.oliveira@gmail.com

Academic editor Eric Ward

Additional Information and Declarations can be found on page 15

DOI 10.7717/peerj.17109

Copyright 2024 Oliveira et al.

Distributed under Creative Commons CC-BY 4.0

#### **OPEN ACCESS**

# Critical areas for sea turtles in Northeast Brazil: a participatory approach for a data-poor context

Yedda Christina Bezerra Barbosa de Oliveira<sup>1</sup>, Douglas Nazareth Rivera<sup>2</sup>, Luciano Carramaschi de Alagão Querido<sup>3</sup> and José da Silva Mourão<sup>4</sup>

- <sup>1</sup> Programa de Pós-Graduação em Etnobiologia e Conservação da Natureza, Universidade Federal Rural de Pernambuco, Recife, Pernambuco, Brazil
- <sup>2</sup> Programa de Pós-Graduação em Conservação da Fauna, Universidade Federal de São Carlos, São Carlos, São Paulo, Brazil
- <sup>3</sup> Centro de Estudos Integrados da Biodiversidade Amazônica, Instituto Nacional de Pesquisas da Amazônia, Manaus, Amazonas, Brazil
- <sup>4</sup> Departamento de Biologia, Universidade Estadual da Paraíba, Campina Grande, Paraiba, Brazil

# **ABSTRACT**

Fishing is one of the main threats to sea turtles due to the risk of entanglement in lost nets, vessel collision and mortality due to incidental catches. In Brazil, most of the studies regarding fishing interactions with sea turtles are focused on pelagic longline fisheries in the South and Southeast regions. However, their main reproductive areas in Southwest Atlantic RMU occur in Northeast Brazil, which overlaps small-scale coastal gillnet fisheries. Here, we aimed to use ethnobiology and participatory approaches as simple and cost-effective methods to identify areas for sea turtle conservation where impacts from small-scale fisheries are most likely. Expert captains were trained to recording sea turtle sightings during navigations from the landing port to the fishing grounds, informing their folk nomenclatures. By interpolation of environmental data (chlorophyll and bathymetry) and ecological data, we predicted habitats of 3,459.96 km<sup>2</sup> for Caretta caretta, Chelonia mydas, and Eretmochelys imbricata and fishing zones of 1,087 km<sup>2</sup> for management in 20 m and 50 m depths. Our results contributes to ongoing discussions of bycatch mitigation for sea turtle species and identification of habitats. We highlights the importance of considering particularities of overlapped areas in marine spatial planning and co-management arrangements.

**Subjects** Conservation Biology, Marine Biology, Natural Resource Management, Spatial and Geographic Information Science

**Keywords** Participatory GIS, Local ecological knowledge, Ethnobiology, Small-scale fishery, Conservation

#### **INTRODUCTION**

Fishing is one of the main threats to ecosystems, exerting pressure not only on target species for coastal and oceanic fisheries (*i.e.*, overfishing), but also on species with no commercial value (*i.e.*, bycatch) (*ICMBIO*, 2016; Sandoval Gallardo et al., 2021; Karnad, 2022). The impacts of fishery activity on sea turtles, as with most marine megafauna, are often the accidental capture in gillnets, lines and hooks, and collision with vessels, which

results in mortality (*Lewison et al., 2004; Fuentes et al., 2023*). Large regions of the ocean where industrial fisheries overlaps sea turtle distribution have been well understood but it is not the same for small-scale fisheries (*Kroodsma et al., 2018; Sequeira et al., 2019*). The lack of technology for identifying, tracking and monitoring artisanal boats is the main limitation (*Sequeira et al., 2019*).

One conservation strategy for species with a wide distribution, such as sea turtles, is to define segments of populations spatially that are exposed to similar anthropogenic threats and biogeography (*i.e.*, regional management units or RMUs; *Wallace et al.*, 2010, 2023). Five species of sea turtles inhabit the Southwest Atlantic RMU in migratory corridors, feeding grounds and nesting areas: green turtle (*Chelonia mydas*), hawksbill (*Eretmochelys imbricata*), loggerhead (*Caretta caretta*), leatherback (*Dermochelys coriacea*), and olive ridley (*Lepidochelys olivacea*). Conservation status ranges from "least concern" for *C. mydas* to "critically endangered" for *E. imbricata* locally (*ICMBIO*, 2016), and from "vulnerable" for *C. caretta*, *D. coriacea* and *L. olivacea* to "endangered" for *C. mydas* globally (*IUCN*, 2023). This RMU comprises Brazil, Argentina and Uruguay, where species occur in more than one life stage under high mortality rates (*Cantor et al.*, 2020).

Most of the studies regarding fishing interactions with sea turtles in Brazil are about pelagic longline and industrial trawling fisheries, in the subtropical areas of the South and Southeast region (*Fiedler et al., 2012; Schroeder et al., 2016; Duarte, Broadhurst & Dumont, 2019; Lopez-Mendilaharsu et al., 2019; López-Mendilaharsu et al., 2020*). However, it is mainly in the tropical region of the Northeast where the reproductive areas are found (*Marcovaldi & dei Marcovaldi, 1999; ICMBIO, 2016*). Even though it is known that gillnet is the greatest threat to turtles, there are knowledge gaps in the region (*Guebert, Barletta & Costa, 2013; Nogueira & Alves, 2016*).

In 2021, Brazil signed an agreement with Global Fishing Watch to provide tracking data from industrial fishing vessels, but information is still lacking for artisanal vessels (*Vosburgh, 2021*). Moreover, it is widely known that the Brazilian government has not had reliable official data on fisheries for at least 10 years (*Neto et al., 2021*). Developing countries such as Brazil require urgent conservation actions even if biological data is scarce or insufficient to guide decision-making. Although a high value is placed on standardized, large-scale biological data collection in conservation, natural resource management has already been done even without scientific data by communities in self- and co-management systems worldwide for a long time (*Ostrom, 2009; Castello, 2023*).

One way to enable conservation to be carried out in data-poor areas is to conduct participatory research, (here defined as "systematic inquiry in direct collaboration with those affected by an issue being studied for the purpose of action or change" per *Vaughn & Jacquez, 2020*). Citizen science and local ecological knowledge are ways to contribute to scientific knowledge and field experience, addressing complex questions about social-ecological systems (*e.g.*, natural resource management, fishery management, species distribution, abundance and behavior) (*McKinley et al., 2017; Bonney et al., 2021; Tengö et al., 2021*). Citizen science consists of the public participation in scientific research and production, and has become popular with the availability of information technology infrastructures to process, organize and share data (*McKinley et al., 2017; Fraisl et al.*, 2022). Local ecological knowledge is accumulated from the practical relationship that people have with the natural resources used. This relationship can be historical when transferred over generations or from observation and shared experience in the same generation (*Narchi et al., 2014; Silvano et al., 2023*). Folk taxonomy, for example, consists of naming and classifying organisms using a set of traditional values and empirical observations (*Medeiros et al., 2022*).

Involving local communities in monitoring allows knowledge to be produced for users and resource management at specific scales of time and space. It also allows that problems or fundamental issues in the locality to be addressed, which may not correspond to the issues identified by scientists or decision-makers (*e.g.*, top-down approaches in conservation). Involving local stakeholders in monitoring has also been shown to improve management responses at the local scale, leading to faster and more cost-effective implementation of decisions, if compared to monitoring arrangements imposed by scientists (*Castello*, 2023). Participatory approaches make it possible to map specific small-scale fishing territories, for example, and provide important data to support the management, conservation, and ecology of marine species (*Verutes et al.*, 2020; *Silvano et al.*, 2023). Some benefits include the definition of marine protected areas (MPAs), the indication of distribution patterns of species and the creation of fishing rules (*Silvano et al.*, 2023).

The use of geotechnologies applied to studies of marine megafauna, such as sea turtles, has increased (Verutes et al., 2020; Costanza et al., 2021), but it is still not common if compared to applications to forest ecosystems (Novo et al., 2005). The integration of remote sensing techniques and mathematical optimization with environmental data of significant biophysical characteristics, such as depth, distance from the coast, water transparency, surface temperature, and chlorophyll concentration in the ocean can be an important tool in the characterization of areas of occurrence of certain animal species (e.g., preferred habitats). Sea turtles have been shown to have a positive relationship with shallow waters with high chlorophyll concentration, as they are a proxy for productivity, foraging availability, and habitat selection (Kobayashi et al., 2008; McCarthy et al., 2010). Although turtles do not consume chlorophyll directly, many of their preferred prey may be more abundant in these areas, as indicated by studies with Caretta caretta in the North Pacific Ocean (Polovina et al., 2004; Kobayashi et al., 2008) and the North Atlantic (McCarthy et al., 2010), and Lepidochelys olivacea in the Bay of Bengal (Mishra et al., 2022). Studies that have not confirmed spatial correlation with chlorophyll concentration may be explained by dietary preference biases (*Polovina et al., 2004; Roberts et al., 2021*) or reproductive ecology (Behera et al., 2018). Caretta caretta preferentially feed on invertebrates which may cause them to avoid areas of high chlorophyll concentration and seagrasses (Roberts et al., 2021). Moreover, analyses of stomach contents of L. olivacea tracked in the North Pacific Ocean demonstrated that their prey was found in deeper areas than the shallow waters where chlorophyll concentration is higher (*Polovina et al., 2004*). In that case, time spent at the water surface may be due to post-nesting migrations or increasing body temperature by basking and not necessarily due to foraging (Behera et al., 2018).

Identifying areas of high use by sea turtles and mitigating the impacts of fishery bycatch are challenges, especially in the context of the wide range of small-scale fisheries in coastal communities. However, it must be considered for long-term conservation efforts (*Hamann et al., 2010*). These species become more sensitive to bycatch due to their population dynamics, specifically, they have later sexual maturity and low recruitment rates (*Lutz, Musick & Wyneken, 2002*), which can lead global population decline with frequent removal of adults (*Lewison et al., 2004*). Furthermore, with the increased intensity of fishing operations in high-abundance areas for turtles, mortality from accidental capture is expected to increase (*Lewison et al., 2004*; *Putman, Hawkins & Gallaway, 2020*). It makes urgent a better understanding of the implications of conservation efforts and regulations to achieve the target of bycatch reduction (*Putman, Hawkins & Gallaway, 2020*).

In this sense, there is a gap in the literature regarding turtle habitats in overlapping small-scale fishing areas in Northeastern Brazil. To our knowledge, this is the first study that aims to fill this gap. The overall aim of this study was to use ethnobiology and participatory approaches as simple and cost-effective methods to identify areas for sea turtle conservation where impacts from small-scale fisheries are most likely. To achieve this we aimed to (i) identify sea turtle species in interaction with small-scale fisheries, and (ii) predict their habitats and evaluate a degree of risk of interaction based on the spatialization and intensity of coastal fisheries. We used a participatory and complementary approach by integrating the local ecological knowledge of fishers and ecological modeling to provide information for decision-makers concerning endangered species conservation and marine spatial planning.

# **MATERIALS AND METHODS**

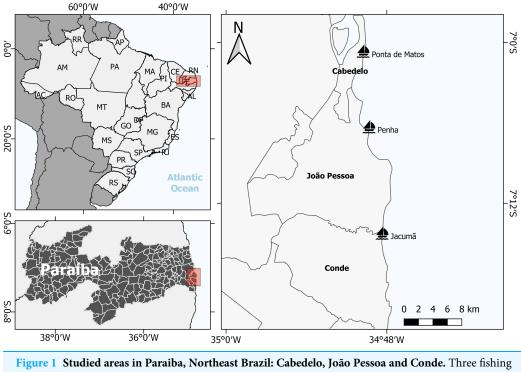
#### Study area

Located in northeastern Brazil, Paraíba state has 138 km of coastline (Fig. 1), where canoes and boats are traditional vessels of small-scale fishery. Gillnets are the main fishing gear used, and the studied communities are among the urban areas with the highest artisanal fishing productivity (Ponta de Matos, Penha and Jacumã) (*IBAMA*, 2005, *FUNDAÇÃO PROZEE*, 2006; *Mariano & Rosa*, 2010).

#### Data collection and statistical analyses

Participant observation was done before beginning data collection at the three landing ports. Regular visits to the fishing villages to meet the community and their routine were ways to gain rapport with the fishers, building a relationship of trust between the potential survey participants and the researcher (*Albuquerque et al., 2014; Awabdi et al., 2021*).

We identified local experts using the snowball method, which is used with small-scale fishers in ethnobiology research and consists of a chain of referral among the survey participants (*Albuquerque et al., 2014; Costanza et al., 2021; Martins et al., 2022*). We asked fishers about the captains who had the most navigation experience (*i.e.*, long years, fishing frequency) and knowledge about the main fishing grounds accessed in each community. We believed that the captains would provide more realistic information on the areas where sea turtle habitats and fishing activity overlapped.



communities where volunteers were recruited: Ponta de Matos, Penha and Jacumã, respectively. Full-size 🖬 DOI: 10.7717/peerj.17109/fig-1

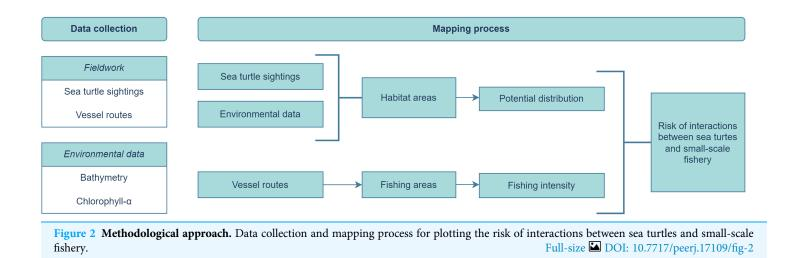
We specifically selected nine captains from the landing ports at Ponta de Matos (n = 3), Penha (n = 3), and Jacumã (n = 3) to avoid duplicate information on the same vessel. However, all crew members have received training to help the captain to record sea turtle sightings (date, time) and ethnobiological data (*e.g.*, number of individuals, life stage, sex and folk name).

During navigation from the landing port to the fishing grounds, fishers on board the vessels recorded sightings of free-swimming turtles. Each vessel was tracked by the GPS logger tracker (I-gotU USB GPS Logger–GT600), which was programmed to receive geolocations at 5-min intervals (*Vieira et al., 2017*), working for 15 days and being replaced when discharged. Due to budget constraints, we only purchased nine GPS trackers. The daily records began in the early-morning hours and ended in the late afternoon. Captains were responsible for recording sea turtle sightings in a logbook, but all crew members could assist the captain to find the individuals.

We presented a board with photographs of the sea turtle species from Brazil to the fishers who recorded sightings at the species level. Photographs were at different angles, with submerged and surface images with the scientific name given on the back. It allowed us to assess the fisher's ability to recognize the species (*Awabdi et al., 2021*) and the correspondence between the scientific and folk nomenclatures. Only three fishers recorded sightings as "turtle", which did not impact the correspondence test.

Comparisons between three communities were made by a one-way ANOVA followed by Tukey's *post hoc* multiple comparison test. Fully-structured interviews were conducted





to assess the socio-economic attributes of fishers (*e.g.*, target species, fishing gear, fishing frequency, source of income, vessel type). Fishers were informed verbally about the Free Prior and Informed Consent to authorize the use of information provided for the research. Participant observation, interviews and field sampling were carried out from June to November 2018.

#### Identifying sighting points and fishing areas

The data from the daily route of the vessel was extracted from the GPS, with a Python script (see Supplemental Material) that allowed for the identification of sighting points and fishing areas. Sighting points were defined based on the association of date and time information collected in the logbook by the fishers and the GPS position (Fig. 2). However, due to the small sample size, it was not possible to produce species-specific analysis as such we maintained all sighting information on the analyses. Fishing areas were defined as the minimum convex polygon containing all GPS information for all vessel routes, separated between the communities (Fig. 2).

#### Environmental data and area of habitat prediction

The environmental data used were surface reflectance as an indirect measure of surface chlorophyll- $\alpha$  for coastal waters (*Chan, Fan & Yao, 2022*) and the bathymetry data from the Bathymetry Project (*Ladeira Neto & Roza, 2013*) was used to help define a physical barrier to the distribution of turtle species (*Kobayashi et al., 2008; McCarthy et al., 2010*). Surface reflectance is the amount of light reflected by the surface of the earth, for this article we choose band eight of MODIS/Terra MODOCGA (*NASA, 2022*) which provides daily measurements with a spatial resolution of 1 km (*Vermote & Wolfe, 2015*), and can be used in studies of concentration of chlorophyll- $\alpha$  in coastal waters (*Longhurst & Glen Harrison, 1989; Groom et al., 2019*).

For each day of the sightings, we extracted the daily measurements from MODOCGA for each of the sighting points and selected all pixels for that day with the same value. From the integration of all data, a layer was obtained for each day of observation and the

"Habitat Area" (*i.e.*, areas with similar environmental conditions to the sighting sites) was delimited. We also calculated "Potential Distribution", by following the steps below:

1. A 1 km<sup>2</sup> grid was created (equivalent to the spatial resolution of the MODIS/Terra MODOCGA product);

2. The areas of each daily layer were identified in the pixels inside the mesh and transformed into centroids with a value of 1;

3. With the "spatial join" process, the sum total of values for spatially correlated pixels within the  $1 \text{ km}^2$  grid with the centroids of the daily layers was calculated.

This value indicated an index of the potential distribution of sea turtles per area, representing the sum of the number of times that a location appeared in each of the layers, for each day of sighting, ranging from 0 to 9. Allied with the analysis of habitat areas, a map was prepared with an index of the potential distribution of sea turtles within these areas.

#### Mapping risk of fishery interaction with sea turtles

We created degrees of fishing intensity defined by the concentration of vessel routes in each community. The areas with the greatest intersections of routes in the 1 km<sup>2</sup> window were considered as having a higher probability of impact on sea turtles. We have a data variation between 0 and 71 fishing trips at the sites. Since we did not have a normal distribution for the fishing intensity with the raw data and neither by adding the constant one to the log-transformed data, we used the bootstrap based on 1,000 replications to calculate the confidence intervals at the 95% level. Raw data: 0.3908, 0.5593; log-transformed data: 0.2034, 0.2360. Analyses were performed in R software, version 4.2.3 (*R Core Team, 2023*), using the "boot" package (*Canty & Ripley, 2022*).

"Risk of interaction" is defined as the risk of entanglement or vessel collisions, calculated by multiplying the "Potential Distribution" with "Fishing Intensity" made in the same spatial grid with 1 km<sup>2</sup> as the "Habitat Area" (*Verutes et al., 2020; Costanza et al., 2021*). To ensure that both "Potential Distribution" and "Fishing Intensity" were on a similar scale and given the same weight, they were both converted to a base 10 logarithmic scale. This allowed them to be accurately compared and combined to create the 'Risk of Interaction' score, using the Inverse Distance Weighting method (IDW; *Bartier & Keller, 1996*) we extrapolated the results for the entirety of the "Habitat Area" based on the distance to the calculated value.

#### RESULTS

#### Ethnobiological data

We recorded a total of 218 sightings, of which 51.37% (n = 112) were not identified at the species level by the fishers, being noted only as "turtle". Among records with a species-level identification (n = 106), most of our records were from "tartaruga-verde" (*C. mydas*, n = 88), which can be explained both by their behaviour of using the coastal habitat and by the ease of morphological identification (shape and colour of the carapace and head). "Tartaruga-cabeçuda" (*Caretta caretta*, n = 11) and "tartaruga-de-pente" (*Eretmochelys imbricata*, n = 7) were less recorded, although this identification was difficult even for the researchers since the sightings were about 5 m away from the boat. Adults (47.20%) were

Table 1         Fishers' efforts to record turtle sightings in coastal communities of Paraiba, Northeastern Brazil.			
Fisher ID	Sightings (n)	Effort (days)	Landing port
1	65	16	Ponta de Matos
2	7	2	Ponta de Matos
3	61	6	Ponta de Matos
4	5	1	Penha
5	22	7	Penha
6	7	2	Penha
7	30	10	Jacumã
8	19	3	Jacumã
9	2	2	Jacumã

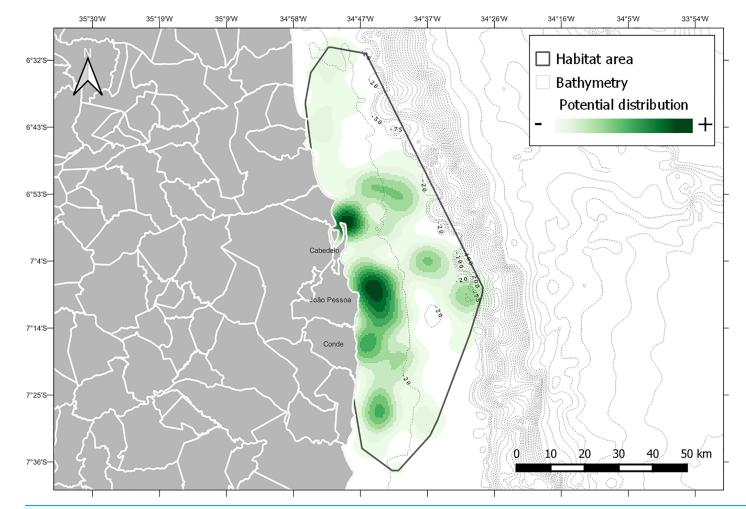
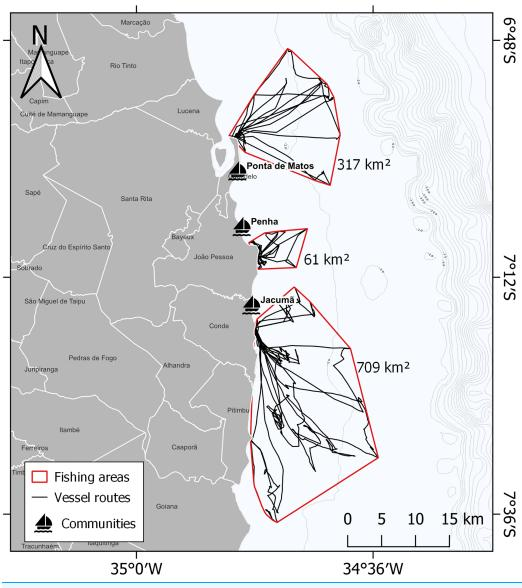
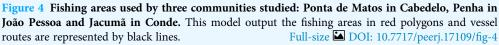


Figure 3 Habitat areas of sea turtles along the Paraiba coastline. Modeling was obtained using ethnobiological and environmental (chlorophyll and bathymetry) datasets from NASA (2022) and CPRM at https://www.cprm.gov.br/publique/Geologia/Geologia-Marinha/Projeto-Batimetria-3224.html. Bathymetry is represented by black dotted line. Potential distribution is represented in degrees from lowest (white) to highest (green) occurrence. Full-size DOI: 10.7717/peerj.17109/fig-3

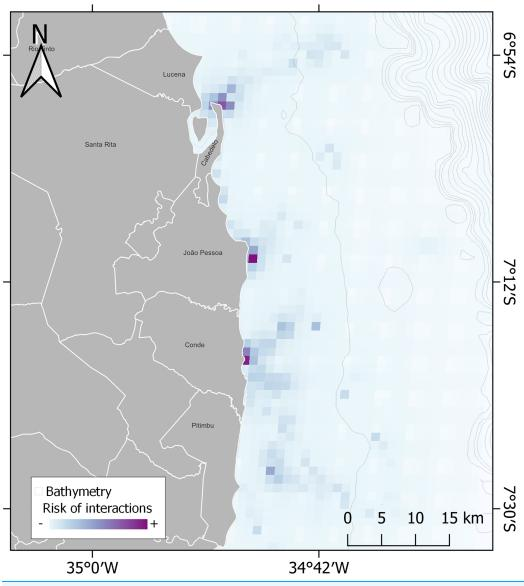


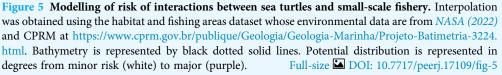


sighted more than juveniles (13.30%), and identification of sex occurred only for males (n = 2).

There was a significant difference in correspondence of folk and scientific taxonomy between fishing landing sites (p < 0.05), where classification match in Ponta de Matos and Penha (75%) was higher than in Jacumã (45%).

Most of our records (61%) were from Ponta de Matos as a result of the greater engagement of these fishers. All communities had similarity in the gears used and target species in the fisheries. All the fishers (n = 9) reported using gillnets in the catches of important reef fishery resources (*Medeiros et al., 2018*): "robalo" (*Centropomus* 





*undecimalis*), "chicharro" (*Selar crumenophthalmus*), "cioba" (*Lutjanus analis*) and "cavala" (*Scomberomorus cavalla*). Only one fisher also reported using a line and hook.

However, there were differences between the dependency on fishing activity for income between communities. In Jacumã, all fishers have fishing as their only source of income, which did not occur in Ponta de Matos (33.33%) and Penha (66.67%). Although all were characterized as small-scale fishers, a motorboat was common only in the Jacumã fishing fleet. In the others, rafts were usually present (Fig. S1). Table 1 shows the fishers' effort for recording sea turtle sightings from each landing port.

#### Sea turtle habitat and fishing areas

We have identified sea turtle habitats in shallow reefs of up to 50 m on the coast of Paraíba, overlapping with areas used by small-scale fishers. A total of 192 sea turtle sightings were recorded, corresponding to 42 daily images from MODIS/Terra MODOCGA. Some daily data were not available for the region, so only 28 daily images were analyzed. Sea turtle habitats were delineated by a bounding box (delimiting polygon surrounding the sighting points).

Using the 28 remote sensing images, 3,459.96 km<sup>2</sup> of habitat areas for sea turtles on the coast of Paraíba were identified. Based on the occurrence sites, the habitat areas corresponded to locations with this same pattern of reflectance data (*i.e.*, data regarding the concentration of chlorophyll in the ocean). Chlorophyll concentration was directly related to the gradient of green, brown and calcareous algae and macroalgae, and phytoplankton community. The prediction of habitats for sea turtles based on the concentration of chlorophyll in the ocean related to the availability of resources and feeding zones for the species. Allied with the analysis of habitat areas, a map was prepared with an index of the potential distribution of sea turtles within these areas (Fig 3).

Summing the areas in use by the three communities, there was a total of 1,087 km<sup>2</sup> on the coast of Paraiba up to the continental shelf, with Jacumã having the greatest fishing use area (Fig. 4). In Fig. 5, we have identified a high risk of interaction near landing ports and coastal habitats for sea turtles species.

#### DISCUSSION

Our study addresses, for the first time, information about specific areas that may have high fishing impacts on sea turtles in Northeast Brazil. It may help to improve regulations in small-scale fisheries to mitigate threats. For example, the full protection from extractive activity in fishing grounds (*e.g.*, no take zones) may generate negative effects in the livelihood of fishers and reinforce overexploitation. The co-management of marine resources (*i.e.*, natural resource management shared between social and private actors; *Carlsson & Berkes*, 2005) can help to reach ecological and social goals in social-ecological systems, but the level of dependence on fishing for income is a key factor for the successful outcomes (*Cinner et al.*, 2012).

We also address important issues: (i) fishers' knowledge about sea turtle occurrence helps to predict their preferred habitats and highlights risks of interaction in overlapping areas (*e.g.*, foraging grounds and fishing areas), and (ii) it is a low-cost method to identify fishing areas in locations with poor or absent data on small-scale fisheries.

#### Mapping critical areas for sea turtles

Aggregations of *C. mydas* found mainly up to 20 m depth were expected and can be explained by the results also found by *Santos et al.* (2015) regarding its foraging behaviour on the Brazilian coast. Our habitat area results are also consistent with a previous study on the diving behaviour of loggerhead and green turtles that show that they spend most of their time at depths of up to 100 m (*Fiedler et al.*, 2012). In tropical reefs, green turtles have a benthic herbivore foraging pattern (*Santos et al.*, 2015), which is consistent with the

feeding habits on the Paraiba coast. Even in urban and temperate zones of the Pacific Ocean, seagrass pastures prove to be an important resource. Knowledge about the distribution of prey species indirectly provides information on foraging habitats preferred by *C. mydas* (*Lemons et al., 2011*), which could increase the available information if complemented by data collection with the use of geotechnologies. Coastal fisheries overlap mainly green turtles habitats due to their coastal patterns. Besides the risk of bycatch, gillnets also lead to the animals' mortality indirectly, by facilitating the entry of infectious agents through the injuries caused by the gear (*Domiciano, Domit & Bracarense, 2017*).

Similar to other sea turtle species, *E. imbricata* has philopatric behavior and has regular spawning areas in Paraiba (*Simões et al., 2021*). They also use these tropical waters as feeding grounds and play an important role in reef structure and dynamics (*León & Bjorndal, 2002*). *Caretta caretta* are considered abundant on the coast of Brazil, and they have reproductive and ecological similarities to *E. imbricata*, such as the number of hatchlings, nests and similar spatiotemporal reproductive periods (*Relvas et al., 2022*). Some studies applied to remote sensing and mathematical optimization have allowed to identify species' area of habitat (*Brooks et al., 2019*), monitor wildlife (*Behera et al., 2018*), and designate MPAs (*Kachelriess et al., 2014*). A global review of satellite telemetry studies on green turtles (*Scott et al., 2012*) identified coverage of marine protected areas in aggregation areas of this species. As the telemetry tool is expensive, our work presents a low-cost and feasible alternative to map habitat use and aggregations, not only for sea turtles but it may also be replicable for other megafauna species, which are easily sighted by local communities.

#### Conservation efforts benefit nature and small-scale fishers

Our method also allows identification of important areas for small-scale fisheries and can guide decision-making for marine spatial planning. Generally, marine protected areas are established for the conservation of a particular species or ecosystem without taking into account the socio-ecological aspects of the system (*Cinner et al., 2012*). Such a top-down approach usually involves conflicts with users that are intrinsically dependent on these environments, which become closed with prohibition or restriction of access to their natural resources (*Cinner et al., 2012*; *Karnad, 2022*). In this sense, by participatory mapping of threatened species and marine territories used by fishers, management agreements that depend on the regulatory compliance of MPA users, as well as their perception of conservation objectives, can be facilitated (*Karnad, 2022*). The approach of justice and socio-environmental management present in political ecology can avoid situations of worsening persecution of marginalized populations without neglecting the conservationist purpose (*Aswani et al., 2018*).

When spatial or temporal restrictions on fishing are not adequate for MPAs, the bycatch reduction technologies may contribute to controlling the negative impacts of fisheries. Using green light (*Wang, Fisler & Swimmer, 2010*) or ultraviolet light (*Wang et al., 2013*) on gillnets can reduce incidental sea turtle catches by up to 63.9% (*Ortiz et al., 2016*), without affecting the catch of the target species. In addition, this bycatch reduction technology can be multi-taxa, avoiding the capture of seabirds as well (*Mangel et al., 2018*).

Identifying where impacts of small-scale fishery are most likely, such as through participatory mapping, may help to define specific areas for combining appropriate strategies to mitigate threats. Moreover, the interaction of turtles with fisheries also results in financial loss for fishers (*e.g.*, gear loss or destruction), which may ease the adoption of bycatch reduction technologies and economic incentives (*e.g.*, eco-labeling and certification) encouraged by public policies (*Gandini & Frere, 2012; Lent & Squires, 2017*).

As is traditional in small-scale fisheries in Brazil (*Guebert, Barletta & Costa, 2013*), the three fishing communities in Paraiba use mainly gillnets. This gear is known for its high risk of causing accidental captures, along with trawl and pelagic longline (*Lewison et al., 2004; Panagopoulou et al., 2017; Awabdi et al., 2021*). In a study concerning the impact caused by Peruvian small-scale fisheries on turtle species, the mortality rates presented for gillnet catches were very high (41%). This magnitude could still be underestimated in a region with weak species protection measures and monitoring of fishing activity, which already has a diffuse effort (*Alfaro-Shigueto et al., 2011*).

Among the monitored areas, the fishery in Jacumã has the greatest potential of fishing interaction with sea turtles, based on the use of 709 km<sup>2</sup>, which is about eleven times larger than Penha, for example. This result highlights the importance of knowing the socioeconomic aspects of fishers, and the need for fishery characterization to obtain a greater dimension of the pressure on the stocks of target and accessory species. Mapping fishing routes with small-scale fishers is a simple and cost-effective way to increase knowledge about the use of fishing areas and predict potential impacts for species in overlapping areas. Furthermore, it provides relevant information for understanding the socioecological dynamics, which can be fundamental to meet social and ecological goals in co-management systems (*Cinner et al., 2012*). Similarly, for other threatened marine species (*Lopes et al., 2019*; *Costanza et al., 2021*), participatory GIS has proven to be a viable alternative for gathering information in developing countries that lack reliable information for decision-making on the management and conservation of sea turtles.

The weakness in species recognition in Jacumã may be explained by the (i) isolation of the community compared to the others, (ii) wide fishing zones that reduce the number of encounters with marine vertebrates, and (iii) limitation of the visual field on board due to equipped with a cabin, such as motorboats (Fig. S1).

#### Limitations and future directions

Limitations of this work involve the difference in sampling effort among fishers and the low number of fishers engaged in data collection, even though it was enough to provide relevant information on species occurrence, local ecological knowledge and threats. For future studies, a larger sample considering seasonal dynamics of fisheries and more localities is recommended, as well as detailing deeper layers of ethnobiological data. This study comprised the winter months, but fishing occurs all year round, with different target-species varying along seasons. In an evaluation of the interactions of juvenile green turtles with gillnets in Southern Brazil, it was found that the highest capture rates occurred at the end of the rainy season, although the level of mortality was higher at the beginning of the dry season. In this area, the dry season corresponds to the coldest period of the year, which could explain the animals' physical restrictions at low temperatures (*López-Barrera*, *Longo & Monteiro-filho*, 2012). In contrast, the period with the lowest temperatures in our study area occurs during the rainy season. This highlights the need for a better understanding of the dynamics of bycatch and mortality due to small-scale fishery throughout the year in this region. We recommend gathering information on bycatches and strandings from fishing communities with a long-standing relationship of trust with the research team.

Characterization of fisheries from a socioeconomic perspective can be important to understand the role of fishing in the subsistence of families, which will influence effort (*e.g.*, more or fewer days spent at sea), gear, target species of capture and pressures on accessory species. In coastal fisheries along the southeastern coast of the USA, higher bycatch rates of juvenile sea turtles were found in recreational fisheries, which indicates the importance of considering other fishing categories in future studies (*Putman et al., 2023*). Although expensive, the satellite telemetry studies would complement the information acquired by participatory monitoring, broadening the knowledge of how individuals use areas with fishing activity. It is also recommended that temperature be considered among the environmental data for satellite remote sensing since it proved to be relevant for modeling the occurrence and distribution of species (*Lopes et al., 2019*; *Costanza et al., 2021*). In a global review of *Chelonia mydas* diet, the temperature of the sea surface has also shown to influence its dietary preference. In warm areas, with temperatures above 25 °C, the diet was herbivorous, while sites with colder currents tended to influence omnivory (*Esteban et al., 2020*).

# **CONCLUSIONS**

This work contributes to ongoing discussions of bycatch mitigation for threatened and migratory species in Northeast Brazil and highlights the importance of considering particularities of overlapped small-scale fishing areas in marine spatial planning. Our study showed for the first time that fishers' knowledge combined with participatory mapping can provide information about sea turtle habitats and fishing areas in a data-poor context. Our results reinforce the notion that ethnobiological data provides relevant information on species occurrence and support their distribution modeling. Even with little data from fishers, it was possible to find priority areas to help guide immediate actions related to the mitigation of fishery impacts on sea turtles. Furthermore, our approach is feasible to be used in countries with a lack information to help as a source of knowledge that can lead to changes in management of their endangered species. Considering that knowledge about fishing zones is required to ensure that socioeconomic goals are also achieved in marine spatial planning, conservation efforts must be directed toward the strengthening of co-management structures, such as avoiding overexploitation or inequity and improving fishers' compliance to reduce threats to sea turtles.

# ACKNOWLEDGEMENTS

We acknowledge Observatório Marinho program from Instituto Parahyba de Sustentabilidade for assistance with fieldwork. We are grateful to the reviewers for critical comments on previous versions of this manuscript. We also dedicate this work to the fishers from Ponta de Matos, Penha and Jacumã communities that contributed to the operation of this research, without all of you, this reality would not be possible.

# ADDITIONAL INFORMATION AND DECLARATIONS

#### Funding

This work was supported by the Rufford Small Grant (No. 25152-1). The funders had no role in study design, data collection and analysis, decision to publish, or preparation of the manuscript.

#### **Grant Disclosures**

The following grant information was disclosed by the authors: Rufford Small Grant: 25152-1.

### **Competing Interests**

The authors declare that they have no competing interests.

#### **Author Contributions**

- Yedda Christina Bezerra Barbosa de Oliveira conceived and designed the experiments, performed the experiments, analyzed the data, prepared figures and/or tables, authored or reviewed drafts of the article, and approved the final draft.
- Douglas Nazareth Rivera conceived and designed the experiments, performed the experiments, analyzed the data, prepared figures and/or tables, and approved the final draft.
- Luciano Carramaschi de Alagão Querido analyzed the data, authored or reviewed drafts of the article, and approved the final draft.
- José da Silva Mourão analyzed the data, authored or reviewed drafts of the article, and approved the final draft.

#### **Data Availability**

The following information was supplied regarding data availability:

The SIG data is available at FigShare: Bezerra Barbosa de Oliveira, Yedda Christina (2023). Participatory GIS data. figshare. Dataset. https://doi.org/10.6084/m9.figshare. 21957002.v1.

#### **Supplemental Information**

Supplemental information for this article can be found online at http://dx.doi.org/10.7717/ peerj.17109#supplemental-information.

# REFERENCES

Albuquerque UP, da Cunha LVFC, de Lucena RFP, Alves RRN. 2014. Methods and techniques in ethnobiology and ethnoecology. New York: Springer Protocols Handbooks DOI 10.1007/978-1-4614-8636-7.

- Alfaro-Shigueto J, Mangel JC, Bernedo F, Dutton PH, Seminoff JA, Godley BJ. 2011. Smallscale fisheries of Peru: a major sink for marine turtles in the Pacific. *Journal of Applied Ecology* **48**:1432–1440 DOI 10.1111/j.1365-2664.2011.02040.x.
- Aswani S, Basurto X, Ferse S, Glaser M, Campbell L, Cinner JE, Dalton T, Jenkins LD, Miller ML, Pollnac R, Vaccaro I, Christie P. 2018. Marine resource management and conservation in the Anthropocene. *Environmental Conservation* 45(2):192–202 DOI 10.1017/S0376892917000431.
- Awabdi DR, Pestana IA, Vigliar Bondioli AC, Zappes CA, Madeira Di Beneditto AP. 2021. Incidental capture of sea turtles in southeast Brazil: assessment of the perceptions of artisanal fishers. Ocean & Coastal Management 210(1):105696 DOI 10.1016/j.ocecoaman.2021.105696.
- Bartier PM, Keller CP. 1996. Multivariate interpolation to incorporate thematic surface data using inverse distance weighting (IDW). *Computers & Geosciences* 22(7):795–799 DOI 10.1016/0098-3004(96)00021-0.
- Behera S, Tripathy B, Choudhury BC, Sivakumar K. 2018. Movements of olive ridley turtles (Lepidochelys olivacea) in the bay of Bengal, India, determined via satellite telemetry. *Chelonian Conservation and Biology* 17(1):44–53 DOI 10.2744/CCB-1245.1.
- Bonney R, Byrd J, Carmichael JT, Cunningham L, Oremland L, Shirk J, Von Harten A. 2021. Sea change: using citizen science to inform fisheries management. *BioScience* 71(5):519–530 DOI 10.1093/biosci/biab016.
- Brooks TM, Pimm SL, Akçakaya HR, Buchanan GM, Butchart SHM, Foden W,
  Hilton-Taylor C, Hoffmann M, Jenkins CN, Joppa L, Li BV, Menon V, Ocampo-Peñuela N,
  Rondinini C. 2019. Measuring terrestrial area of habitat (AOH) and its utility for the
  IUCN Red List. *Trends in Ecology & Evolution* 34(11):977–986 DOI 10.1016/j.tree.2019.06.009.
- Cantor M, Barreto AS, Taufer RM, Giffoni B, Castilho PV, Maranho A, Beatriz C, Kolesnikovas C, Godoy D, Rogério DW, Dick JL, Groch KR, Rosa L, Cremer MJ, Cattani PE, Valle RR, Domit C. 2020. High incidence of sea turtle stranding in the southwestern Atlantic Ocean. *ICES Journal of Marine Science* 77(5):1864–1878 DOI 10.1093/icesjms/fsaa073.
- **Canty A, Ripley B. 2022.** Boot: bootstrap R (S-Plus) functions. R package version 1.3-28.1. *Available at https://cran.r-project.org/web/packages/boot/boot.pdf.*
- Carlsson L, Berkes F. 2005. Co-management: concepts and methodological implications. *Journal of Environmental Management* 75:65–76 DOI 10.1016/j.jenvman.2004.11.008.
- **Castello L. 2023.** Filling global gaps in monitoring data with local knowledge. *Aquatic Conservation: Marine and Freshwater Ecosystems* **33(5)**:423–430 DOI 10.1002/aqc.3937.
- Chan SN, Fan YW, Yao XH. 2022. Mapping of coastal surface chlorophyll-a concentration by multispectral reflectance measurement from unmanned aerial vehicles. *Journal of Hydro-Environment Research* 44(3921):88–101 DOI 10.1016/j.jher.2022.08.003.
- Cinner JE, McClanahan TR, MacNeil MA, Graham NAJ, Daw TM, Mukminin A, Feary DA, Rabearisoa AL, Wamukota A, Jiddawi N, Campbell SJ, Baird AH, Januchowski-Hartley FA, Hamed S, Lahari R, Morove T, Kuange J. 2012. Comanagement of coral reef social-ecological systems. Proceedings of the National Academy of Sciences of the United States of America 109(14):5219–5222 DOI 10.1073/pnas.1121215109.
- Costanza AB, Guidino C, Mangel JC, Alfaro-Shigueto J, Verutes G, Caillat M, Samanta A, Hines E. 2021. Participatory risk assessment of humpback whale (Megaptera novaeangliae) and leatherback turtle (Dermochelys coriacea) Bycatch in Northern Peru. *Frontiers in Marine Science* 8:1–23 DOI 10.3389/fmars.2021.776965.

- **Domiciano IG, Domit C, Bracarense APFRL. 2017.** The green turtle Chelonia mydas as a marine and coastal environmental sentinels: anthropogenic activities and diseases. *Semina: Ciências Agrárias* **38(5)**:3417 DOI 10.5433/1679-0359.2017v38n5p3417.
- Duarte DLV, Broadhurst MK, Dumont LFC. 2019. Challenges in adopting turtle excluder devices (TEDs) in Brazilian penaeid-trawl fisheries. *Marine Policy* 99(1):374–381 DOI 10.1016/j.marpol.2018.10.048.
- Esteban N, Mortimer JA, Stokes HJ, Laloë J-O, Unsworth RKF, Hays GC. 2020. A global review of green turtle diet: sea surface temperature as a potential driver of omnivory levels. *Marine Biology* **167**:183 DOI 10.1007/s00227-020-03786-8.
- Fiedler FN, Sales G, Giffoni BB, Monteiro-Filho ELA, Secchi ER, Bugoni L. 2012. Driftnet fishery threats sea turtles in the Atlantic ocean. *Biodiversity and Conservation* 21(4):915–931 DOI 10.1007/s10531-012-0227-0.
- Fraisl D, Hager G, Bedessem B, Gold M, Hsing P-Y, Danielsen F, Hitchcock CB, Hulbert JM, Piera J, Spiers H, Thiel M, Haklay M. 2022. Citizen science in environmental and ecological sciences. *Nature Reviews Methods Primers* 2(1):64 DOI 10.1038/s43586-022-00144-4.
- Fuentes MMPB, McMichael E, Kot CY, Silver-gorges I, Wallace BP, Godley BJ, Brooks AML, Ceriani SA, Cortés-gómez AA, Dawson TM, Dodge KL, Flint M, Jensen MP, Komoroske LM, Kophamel S, Lettrich MD, Long CA, Nelms SE, Patrício AR, Robinson NJ, Seminoff JA, Ware M, Whitman ER, Chevallier D, Clyde-Brockway CE, Korgaonkar SA, Mancini A, Mello-Fonseca J, Monsinjon JR, Neves-Ferreira I, Ortega AA, Patel SH, Pfaller JBB, Ramirez MD, Raposo C, Smith C, Abreu-Grobois FA, Hays GC. 2023. Key issues in assessing threats to sea turtles: knowledge gaps and future directions. *Endangered Species Research* 52:303–341 DOI 10.3354/esr01278.
- **FUNDAÇÃO PROZEE. 2006.** Monitoramento da atividade pesqueira no litoral do Brasilconvênio Seap/Prozee/Ibama: 109/2004. In: *Relatório técnico final*. Brasília, DF: MMA/IBAMA.
- Gandini P, Frere E. 2012. The economic cost of seabird bycatch in Argentinean longline fisheries. *Bird Conservation International* 22:59–65 DOI 10.1017/S0959270911000219.
- Groom S, Sathyendranath S, Ban Y, Bernard S, Brewin R, Brotas V, Brockmann C, Chauhan P, Choi J, Chuprin A, Ciavatta S, Cipollini P, Donlon C, Franz B, He X, Hirata T, Jackson T, Kampel M, Krasemann H, Lavender S, Pardo-martinez S, Mélin F, Muller-karger FE. 2019. Satellite ocean colour: current status and future perspective. *Frontiers in Marine Science* 6:485 DOI 10.3389/fmars.2019.00485.
- Guebert FM, Barletta M, Costa MF. 2013. Threats to sea turtle populations in the Western Atlantic: poaching and mortality in small-scale fishery gears. *Journal of Coastal Research* 65:42–47 DOI 10.2112/SI65-008.1.
- Hamann M, Godfrey MH, Seminoff JA, Arthur K, Barata PCR, Bjorndal KA, Bolten AB, Broderick AC, Campbell LM, Carreras C, Casale P, Chaloupka M, Chan SKF, Coyne MS, Crowder LB, Diez CE, Dutton PH, Epperly SP, FitzSimmons NN, Formia A, Girondot M, Hays GC, Cheng IS, Kaska Y, Lewison R, Mortimer JA, Nichols WJ, Reina RD, Shanker K, Spotila JR, Tomás J, Wallace BP, Work TM, Zbinden J, Godley BJ. 2010. Global research priorities for sea turtles: informing management and conservation in the 21st century. *Endangered Species Research* 11(3):245–269 DOI 10.3354/esr00279.
- **IBAMA. 2005.** Boletim Estatístico da Pesca Marítima e Estuarina do Nordeste do Brasil—2004. Tamandaré, PE: Centro de Pesquisas e Gestão de Recursos Pesqueiros do Litoral Nordeste (CEPENE).
- **ICMBIO. 2016.** *Plano de Ação Nacional para a Conservação das Tartarugas Marinhas.* Brasília, DF: Instituto Chico Mendes de Conservação da Biodiversidade.

- **IUCN. 2023.** The IUCN red list of threatened species. Version 2023-1. Available at http://www. iucnredlist.org (accessed 30 December 2023).
- Kachelriess D, Wegmann M, Gollock M, Pettorelli N. 2014. The application of remote sensing for marine protected area management. *Ecological Indicators* 36(5):169–177 DOI 10.1016/j.ecolind.2013.07.003.
- Karnad D. 2022. Incorporating local ecological knowledge aids participatory mapping for marine conservation and customary fishing management. *Marine Policy* 135(3):104841 DOI 10.1016/j.marpol.2021.104841.
- Kobayashi DR, Polovina JJ, Parker DM, Kamezaki N, Cheng I-J, Uchida I, Dutton PH, Balazs GH. 2008. Pelagic habitat characterization of loggerhead sea turtles, Caretta caretta, in the North Pacific ocean (1997–2006): insights from satellite tag tracking and remotely sensed data. *Journal of Experimental Marine Biology and Ecology* **356(1–2)**:96–114 DOI 10.1016/j.jembe.2007.12.019.
- Kroodsma DA, Mayorga J, Hochberg T, Miller NA, Boerder K, Ferretti F, Wilson A, Bergman B, White TD, Block BA, Woods P, Sullivan B, Costello C, Worm B. 2018. Tracking the global footprint of fisheries. *Science* 908(6378):904–908 DOI 10.1126/science.aao5646.
- Ladeira Neto JF, Roza JB. 2013. Relatório de conclusão do Projeto Batimetria: Acordo de Cooperação Técnica entre a CPRM e ANP. Rio de Janeiro, RJ: CPRM, ANP.
- Lemons G, Lewison R, Komoroske L, Gaos A, Lai C-T, Dutton P, Eguchi T, LeRoux R, Seminoff JA. 2011. Trophic ecology of green sea turtles in a highly urbanized bay: insights from stable isotopes and mixing models. *Journal of Experimental Marine Biology and Ecology* 405(1-2):25–32 DOI 10.1016/j.jembe.2011.05.012.
- Lent R, Squires D. 2017. Reducing marine mammal bycatch in global fisheries: an economics approach. In: *Deep Sea Research Part II: Topical Studies in Oceanography*. Vol. 140, 268–277 DOI 10.1016/j.dsr2.2017.03.005.
- Lewison RL, Crowder LB, Read AJ, Freeman SA. 2004. Understanding impacts of fisheries bycatch on marine megafauna. *Trends in Ecology and Evolution* **19(11)**:598–604 DOI 10.1016/j.tree.2004.09.004.
- León YM, Bjorndal KA. 2002. Selective feeding in the hawksbill turtle, an important predator in coral reef ecosystems. *Marine Ecology Progress Series* 245:249–258 DOI 10.3354/meps245249.
- Longhurst AR, Glen Harrison W. 1989. The biological pump: profiles of plankton production and consumption in the upper ocean. *Progress in Oceanography* 22(1):47–123 DOI 10.1016/0079-6611(89)90010-4.
- Lopes PFM, Verba JT, Begossi A, Pennino MG. 2019. Predicting species distribution from fishers' local ecological knowledge: a new alternative for data-poor management. *Canadian Journal of Fisheries and Aquatic Sciences* 76(8):1423–1431 DOI 10.1139/cjfas-2018-0148.
- Lopez-Mendilaharsu M, Sales G, Coluchi R, Marcovaldi M, Giffoni B. 2019. At-sea distribution of juvenile leatherback turtles: new insights from bycatch data in the Atlantic Ocean. *Marine Ecology Progress Series* 621:199–208 DOI 10.3354/meps12997.
- López-Mendilaharsu M, Giffoni B, Monteiro D, Prosdocimi L, Vélez-Rubio GM, Fallabrino A, Estrades A, Santana A, Lara PH, Pires T, Tiwari M, Bolten AB, Marcovaldi MÂ. 2020. Multiple-threats analysis for loggerhead sea turtles in the southwest Atlantic Ocean. *Endangered* Species Research 41:183–196 DOI 10.3354/esr01025.
- López-Barrera EA, Longo GO, Monteiro-filho ELA. 2012. Incidental capture of green turtle (*Chelonia mydas*) in gillnets of small-scale fisheries in the Paranaguá Bay, Southern Brazil. *Ocean and Coastal Management* 60:11–18 DOI 10.1016/j.ocecoaman.2011.12.023.

- Lutz PL, Musick JA, Wyneken J. 2002. The Biology of Sea Turtles, Vol. II. Boca Raton, Florida: CRC Press DOI 10.1201/9781420040807.
- Mangel JC, Wang J, Alfaro-Shigueto J, Pingo S, Jimenez A, Carvalho F, Swimmer Y, Godley BJ.
   2018. Illuminating gillnets to save seabirds and the potential for multi-taxa bycatch mitigation.
   *Royal Society Open Science* 5(7):4–7 DOI 10.1098/rsos.180254.
- Marcovaldi MA, dei Marcovaldi GG. 1999. Marine turtles of Brazil: the history and structure of Projeto TAMAR-IBAMA. *Biological Conservation* 91(1):35–41 DOI 10.1016/S0006-3207(99)00043-9.
- Mariano EDF, Rosa RDS. 2010. Caracterização da pesca artesanal no litoral da Paraíba: embarcações, procedimentos e capturas da pesca embarca. *Boletim Técnico-científico do CEPENE* 18:61–74.
- Martins S, Tiwari M, Rocha F, Rodrigues E, Monteiro R, Araújo S, Abella E, de Santos Loureiro N, Clarke LJ, Marco A. 2022. Evaluating loggerhead sea turtle (Caretta caretta) bycatch in the small-scale fisheries of Cabo Verde. *Reviews in Fish Biology and Fisheries* 32(3):1001–1015 DOI 10.1007/s11160-022-09718-7.
- McCarthy AL, Heppell S, Royer F, Freitas C, Dellinger T. 2010. Identification of likely foraging habitat of pelagic loggerhead sea turtles (Caretta caretta) in the North Atlantic through analysis of telemetry track sinuosity. *Progress in Oceanography* **86(1–2)**:224–231 DOI 10.1016/j.pocean.2010.04.009.
- McKinley DC, Miller-rushing AJ, Ballard HL, Bonney R, Brown H, Cook-Patton SC, Evans DM, French RA, Parrish JK, Phillips TB, Ryan SF, Shanley LA, Shirk JL, Stepenuck KF, Weltzin JF, Wiggins A, Boyle OD, Briggs RD, Chapin SF, Hewitt DA, Preuss PW, Soukup MA. 2017. Citizen science can improve conservation science, natural resource management, and environmental protection. *Biological Conservation* 208:15–28 DOI 10.1016/j.biocon.2016.05.015.
- Medeiros MC, Barboza RRD, Martel G, da Mourão JS. 2018. Combining local fishers' and scientific ecological knowledge: implications for comanagement. *Ocean & Coastal Management* 158(3):1–10 DOI 10.1016/j.ocecoaman.2018.03.014.
- Medeiros MC, Pinto AS, dos Santos DR, Martel G, de Lopes SF, da Mourão JS. 2022. Folk taxonomy and scientific nomenclature: working together for conservation of fishery resources in Brazil. *Journal for Nature Conservation* **68(2)**:126214 DOI 10.1016/j.jnc.2022.126214.
- Mishra RK, Naik S, Mishra S, Mahapatro D, Khadanga MK. 2022. Mass nesting of sea turtles along the east coast of India: a sustainable environmental management approach. *Ecological Informatics* **69(1)**:101648 DOI 10.1016/j.ecoinf.2022.101648.
- Narchi NE, Cornier S, Canu DM, Aguilar-Rosas LE, Bender MG, Jacquelin C, Thiba M, Moura GGM, de Wit R. 2014. Marine ethnobiology a rather neglected area, which can provide an important contribution to ocean and coastal management. *Ocean & Coastal Management* 89(1):117–126 DOI 10.1016/j.ocecoaman.2013.09.014.
- NASA. 2022. LAADS DAAC. Level-1 and atmosphere archive & distribution system distributed active archive center. *Available at https://ladsweb.modaps.eosdis.nasa.gov* (accessed 15 November 2019).
- Neto JBG, de Alencar Goyanna FA, Feitosa CV, Soares MO. 2021. A sleeping giant: the historically neglected Brazilian fishing sector. *Ocean & Coastal Management* 209:105699 DOI 10.1016/j.ocecoaman.2021.105699.
- Nogueira MM, Alves RRN. 2016. Assessing sea turtle bycatch in Northeast Brazil through an ethnozoological approach. *Ocean & Coastal Management* 133:37–42 DOI 10.1016/j.ocecoaman.2016.09.011.

- Novo EML, Ferreira LG, Barbosa C, Carvalho C, Sano EE, Shimabukuro Y, Huete A, Potter C, Roberts DA, Hess LL, Melack JJ, Yoshioka H, Klooster S, Kumar V, Myneni R, Ratana P, Didan K, Miura T. 2005. Técnicas avançadas de sensoriamento remoto aplicadas ao estudo de mudanças climáticas e ao funcionamento dos ecossistemas amazônicos. Acta Amazonica 35(2):259–272 DOI 10.1590/S0044-59672005000200016.
- Ortiz N, Mangel J, Wang J, Alfaro-Shigueto J, Pingo S, Jimenez A, Suarez T, Swimmer Y, Carvalho F, Godley B. 2016. Reducing green turtle bycatch in small-scale fisheries using illuminated gillnets: the cost of saving a sea turtle. *Marine Ecology Progress Series* 545:251–259 DOI 10.3354/meps11610.
- Ostrom E. 2009. A general framework for analyzing sustainability of social-ecological systems. *Science* 325(5939):419–422 DOI 10.1126/science.1172133.
- Panagopoulou A, Meletis ZA, Margaritoulis D, Spotila JR. 2017. Caught in the same net? Small-scale fishermen's perceptions of fisheries interactions with sea turtles and other protected species. *Frontiers in Marine Science* 4:1–15 DOI 10.3389/fmars.2017.00180.
- Polovina JJ, George H, Howell EA, Denise M, Seki MP, Peter H. 2004. Forage and migration habitat of loggerhead (Caretta caretta) and olive ridley (Lepidochelys olivacea) sea turtles in the central North Pacific Ocean. *Fisheries Oceanography* 13(1):36–51 DOI 10.1046/j.1365-2419.2003.00270.x.
- Putman NF, Hawkins J, Gallaway BJ. 2020. Managing fisheries in a world with more sea turtles. Proceedings of the Royal Society B: Biological Sciences 287(1930):20200220 DOI 10.1098/rspb.2020.0220.
- Putman NF, Richards PM, Dufault SG, Seney EE, Katherine L, Gallaway J, Beyea RT, Caillouet CW, Heyman WD, Seney EE, Mansfield KL. 2023. Modeling juvenile sea turtle bycatch risk in commercial and recreational fisheries. *iScience* 26(2):105977 DOI 10.1016/j.isci.2023.105977.
- **R Core Team. 2023.** *R: A language and environment for statistical computing.* Vienna, Austria: R Foundation for Statistical Computing. *Available at https://www.r-project.org/.*
- Relvas CI, Ribeiro MV, Ferreira ES, Miranda MR, Schiavetti A. 2022. Reproductive and ecological similarity between Caretta caretta (Linnaeus, 1758) and Eretmochelys imbricata (Linnaeus, 1766) in southern Bahia (Brazil). *Brazilian Journal of Biology* **82(1)**:e261269 DOI 10.1590/1519-6984.261269.
- Roberts KE, Smith BJ, Burkholder D, Hart KM. 2021. Evaluating the use of marine protected areas by endangered species: a habitat selection approach. *Ecological Solutions and Evidence* 2(1):e12035 DOI 10.1002/2688-8319.12035.
- Sandoval Gallardo S, Fossile T, Herbst DF, Begossi A, Silva LG, Colonese AC. 2021. 150 years of anthropogenic impact on coastal and ocean ecosystems in Brazil revealed by historical newspapers. *Ocean & Coastal Management* 209(245):105662 DOI 10.1016/j.ocecoaman.2021.105662.
- Santos R, Martins A, Batista M, Horta P. 2015. Regional and local factors determining green turtle Chelonia mydas foraging relationships with the environment. *Marine Ecology Progress Series* 529:265–277 DOI 10.3354/meps11276.
- Schroeder R, Bottene BR, Ana RS, Wahrlich R, Queirolo D. 2016. Using the turtle excluder device (TED) in the pink shrimp trawling fishery off southern Brazil. *Latin American Journal of Aquatic Research* 44(5):1123–1129 DOI 10.3856/vol44-issue5-fulltext-21.
- Scott R, Hodgson DJ, Witt MJ, Coyne MS, Adnyana W, Blumenthal JM, Broderick AC, Canbolat AF, Catry P, Ciccione S, Delcroix E, Hitipeuw C, Luschi P, Pet-Soede L, Pendoley K, Richardson PB, Rees AF, Godley BJ. 2012. Global analysis of satellite tracking

data shows that adult green turtles are significantly aggregated in marine protected areas. *Global Ecology and Biogeography* **21(11)**:1053–1061 DOI 10.1111/j.1466-8238.2011.00757.x.

- Sequeira AMM, Hays GC, Sims DW, Eguíluz VM, Rodríguez JP, Heupel MR, Harcourt R, Calich H, Queiroz N, Costa DP, Fernández-Gracia J, Ferreira LC, Golssworthy SD, Hindell MA, Lea M-A, Meekan MG, Pagano AM, Shaffer SA, Reisser J, Thums M, Weise M, Duarte CM. 2019. Overhauling ocean spatial planning to improve marine megafauna conservation. *Frontiers in Marine Science* 6:1–12 DOI 10.3389/fmars.2019.00639.
- Silvano RAM, Baird IG, Begossi A, Hallwass G, Huntington HP, Lopes PFM, Parlee B, Berkes F. 2023. Fishers' multidimensional knowledge advances fisheries and aquatic science. *Trends in Ecology & Evolution* 38(1):8–12 DOI 10.1016/j.tree.2022.10.002.
- Simões TN, dos Santos EMão, Santos AS, Gaiotto FA, Costa MA, de Assis ETCM, da Neves VCS, de Magalhães WMS, Mascarenhas R, Bonfim WAG, Neves JN, Solé M. 2021. Low diversity and strong genetic structure between feeding and nesting areas in Brazil for the critically Endangered Hawksbill sea turtle. *Frontiers in Ecology and Evolution* 9:12 DOI 10.3389/fevo.2021.704838.
- Tengö M, Austin BJ, Danielsen F, Fernández-Llamazares Á. 2021. Creating synergies between citizen science and indigenous and local knowledge. *BioScience* 71(5):503–518 DOI 10.1093/biosci/biab023.
- Vaughn LM, Jacquez F. 2020. Participatory research methods—choice points in the research process. *Journal of Participatory Research Method* 1(1):1–13 DOI 10.35844/001c.13244.
- Vermote E, Wolfe R. 2015. MODOCGA MODIS/Terra ocean reflectance daily L2G-lite global 1km SIN grid V006 [Data set]. Available at https://doi.org/10.5067/MODIS/MODOCGA.006.
- Verutes GM, Johnson AF, Caillat M, Ponnampalam LS, Peter C, Vu L, Junchompoo C, Lewison RL, Hines EM. 2020. Using GIS and stakeholder involvement to innovate marine mammal bycatch risk assessment in data-limited fisheries. *PLOS ONE* 15(8):e0237835 DOI 10.1371/journal.pone.0237835.
- Vieira S, Airaud BF, Jiménez V, Monteiro D, do Rio JC. 2017. Local fishermen participating in sea turtle in-water data collection in São Tomé island. *African Sea Turtle Newsletter* 8:36–38.
- Vosburgh K. 2021. Global fishing watch and Brazil sign agreement to increase fisheries transparency. *Available at https://globalfishingwatch.org/press-release/gfw-brazil-agreement-increase-fisheries-transparency/* (accessed 30 December 2023).
- Wallace BP, DiMatteo AD, Hurley BJ, Finkbeiner EM, Bolten AB, Chaloupka MY, Hutchinson BJ, Abreu-Grobois FA, Amorocho D, Bjorndal KA, Bourjea J, Bowen BW, Dueñas RB, Casale P, Choudhury BC, Costa A, Dutton PH, Fallabrino A, Girard A, Girondot M, Godfrey MH, Hamann M, López-Mendilaharsu M, Marcovaldi MA, Mortimer JA, Musick JA, Nel R, Pilcher NJ, Seminoff JA, Troëng S, Witherington B, Mast RB. 2010. Regional Management units for marine turtles: a novel framework for prioritizing conservation and research across multiple scales. *PLOS ONE* 5:e15465 DOI 10.1371/journal.pone.0015465.
- Wallace BP, Posnik ZA, Hurley BJ, DiMatteo AD, Bandimere A, Rodriguez I, Maxwell SM, Meyer L, Brenner H, Jensen MP, LaCasella E, Shamblin BM, Abreu-Grobois FA, Stewart KR, Dutton PH, Barrios-Garrido H, Dalleau M, Dell'amico F, Eckert KL, FitzSimmons NN, Garcia-Cruz M, Hays GC, Kelez S, Lagueux CJ, Hof CAM, Marco A, Martins SLT, Mobaraki A, Mortiner JA, Nel R, Phillott AD, Pilcher NJ, Putman NF, Rees AF, Rguez-Baron JM, Seminoff JA, Swaminathan A, Turkozan O, Vargas SM, Vernet PD, Vilaça S, Whiting SD, Hutchinson BJ, Casale P, Mast RB. 2023. Marine turtle regional management

units 2.0: an updated framework for conservation and research of wide-ranging megafauna species. *Endangered Species Research* **52**:209–223 DOI 10.3354/esr01243.

- Wang J, Barkan J, Fisler S, Godinez-Reyes C, Swimmer Y. 2013. Developing ultraviolet illumination of gillnets as a method to reduce sea turtle bycatch. *Biology Letters* 9(5):20130383 DOI 10.1098/rsbl.2013.0383.
- Wang JH, Fisler S, Swimmer Y. 2010. Developing visual deterrents to reduce sea turtle bycatch in gill net fisheries. *Marine Ecology Progress Series* 408:241–250 DOI 10.3354/meps08577.